The Disaster Center is dedicated to the idea that disaster mitigation is cost effective and individuals pursuing their own interest are the greatest potential force for disaster reduction.

Please consider making a small donation to the Disaster Center



When disaster mitigation is cost effective, we are on the road to bringing disasters to an end.



# **FEMA**

# **Daily Operations Briefing**

**Tuesday, July 26, 2016** 

8:30 a.m. EDT

## Significant Activity: July 25 – 26



Significant Events: Democratic National Convention

#### **Tropical Activity:**

- Atlantic Tropical cyclone activity not expected next 48 hours
- Eastern Pacific Hurricane Georgette; Tropical Storm Frank
- Central Pacific No tropical cyclones expected through early Thursday morning; Post-Tropical Cyclone Darby (FINAL)
- Western Pacific No activity threatening U.S. territories

#### **Significant Weather:**

- Severe thunderstorms and flash flooding possible Northern and Central Plains
- Rain and thunderstorms Northern Intermountain to Great Lakes, Southwest, Southeast, Central Great Basin to Mid-Atlantic;
   Northeast
- Red Flag Warnings ID
- Isolated dry thunderstorms ID, MT, WY, UT & CO
- Space Weather None observed past 24 hours; none predicted next 24 hours

Earthquake Activity: None


Wildfire Activity: No significant activity

#### **Declaration Activity:**

- FMAG approved Lava Mountain Fire, WY
- Amendment No. 6 to FEMA-4272-DR-TX

### Post-Tropical Cyclone Darby (FINAL)





#### Post-Tropical Cyclone Darby: (Advisory #58 as of 11:00 p.m. EDT) FINAL

- Located 265 miles WNW of Honolulu, HI
- Moving WNW at 9 mph
- Maximum sustained winds 30 mph
- Expected to continue weakening and will dissipate later today

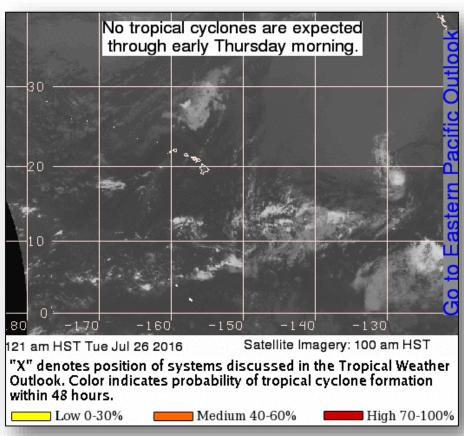
#### **Impacts:**

- No injuries or fatalities reported
- All seaports or airports open
- · All shelters have closed

#### **State/Federal Response:**

- HI EOC returned to Normal Operations
- Region IX IMAT will demobilize today; all LNOs released
- Region IX RRCC not activated; RWC at Watch/Steady State
- No requests for FEMA assistance

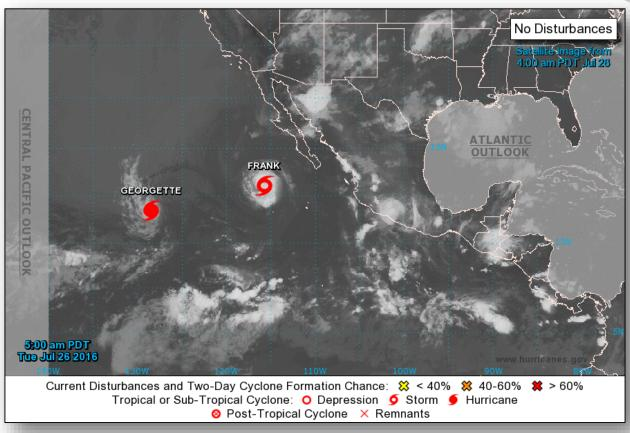
#### Tropical Outlook – Central Pacific






### Tropical Outlook - Eastern Pacific






#### Tropical Outlook – Eastern Pacific







#### **Tropical Storm Frank:** (Advisory #19 as of 5:00 a.m. EDT)

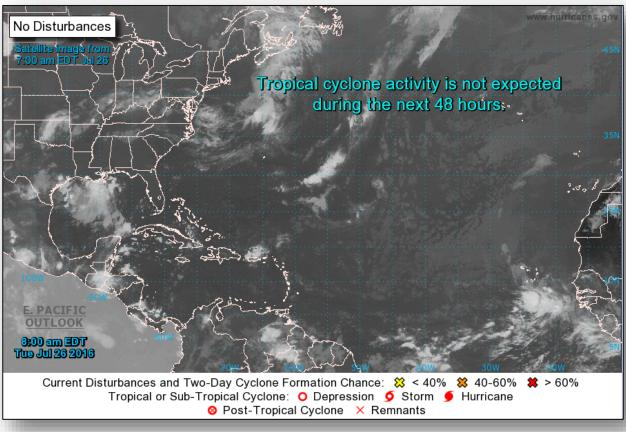
- Located 390 miles WSW of southern tip of Baja California, Mexico
- Moving WNW at 7 mph
- This general motion expected to continue next 48 hours
- Maximum sustained winds 60 mph
- Weakening is forecast
- Should become a tropical depression next 48 hours
- Tropical storm force winds extend 70 miles
- No coastal watches or warnings in effect

#### Hurricane Georgette: (Advisory #19 as of 5:00 a.m. EDT)

- Located 1,240 miles W of southern tip of Baja California. Mexico
- Moving NW at 5 mph
- A turn WNW with some increase in forward speed expected next 48 hours
- Maximum sustained winds 80 mph (Category 1 hurricane)
- Continued rapid weakening forecast next 48 hours
- Expected to become a tropical storm later today
- Hurricane force winds extend 10 miles
- Tropical storm force winds extend 45 miles
- No coastal watches or warnings in effect

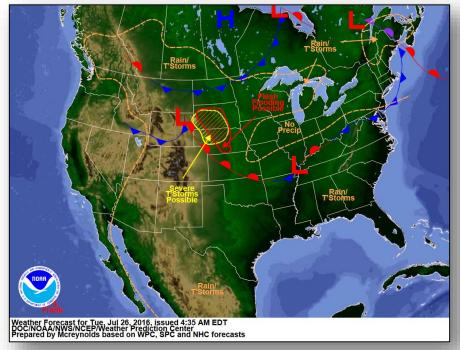
### Tropical Outlook - Atlantic

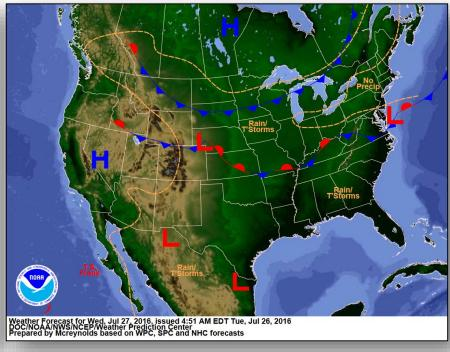




#### National Weather Forecast



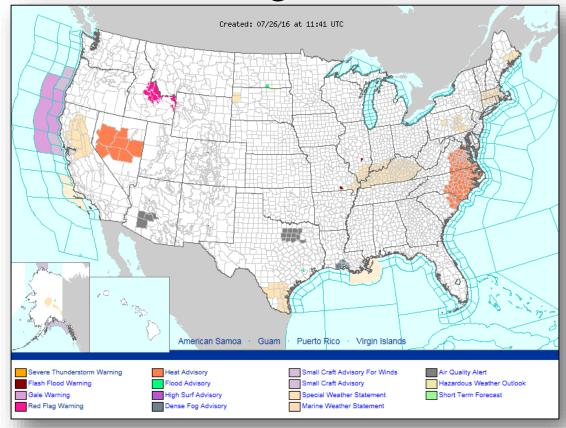




Today Tomorrow

## Active Watches & Warnings

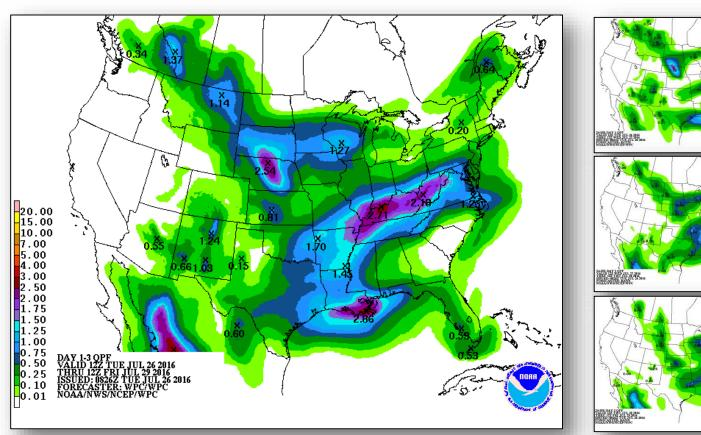


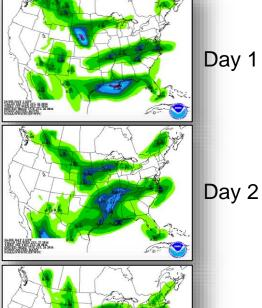


### Precipitation Forecast – Days 1-3



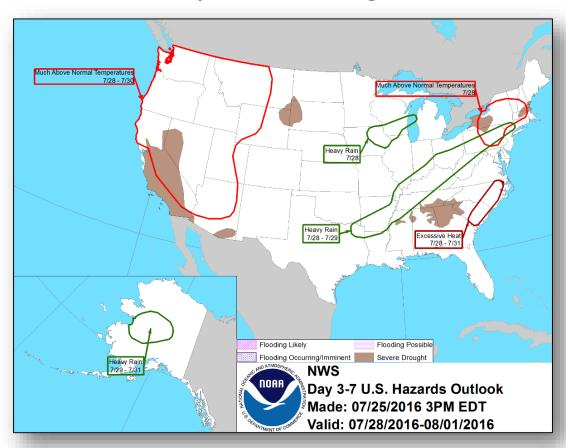
Day 3





# Hazards Outlook – July 28 – August 1

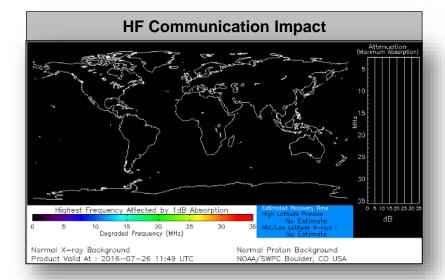





## Space Weather



	Past 24 Hours	Current	Next 24 Hours
Space Weather Activity	None	None	None
Geomagnetic Storms	None	None	None
Solar Radiation Storms	None	None	None
Radio Blackouts	None	None	None





# Lava Mountain Fire – Wyoming



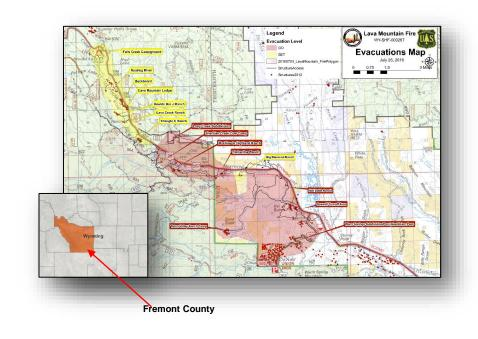
Fire Name	Location	Acres burned	% Contained	Est. Full Containment	FMAG	Structures Lost / Threatened	Fatalities / Injuries
Lava Mountain Fire	Fremont County	6,860	0%	Sept 1, 2016	FEMA-5136-FM-WY Approved July 25	0 / 926 (287 homes)	0/2

#### **Current Situation**

- Fire began on July 11, 2016, on federal land 20 miles NE of Dubois (Fremont County - pop 41k) and moving onto private land
- Threatening communities of Union Pass, Porcupine, Warm Springs, and Hat Butte
- Mandatory evacuations in effect for 789 residents

#### Response

- WY EOC at Normal Operations
- Region VIII RWC remains at Watch/Steady State



# Wildfire Summary



Fire Name (County)	FMAG#	Acres Burned	% Contained	Evacuations (Residents)	Structures Threatened	Structures Damaged / Destroyed	Fatalities / Injuries
			Califo	rnia			
Sand Fire (Los Angeles County)	FEMA-5135-FM-CA	35,155 (+1,983)	10%	Mandatory	10,300 (10,000) homes	6 (1 home) / 18 homes	1/2
Lava Mountain Fire (Fremont County)	FEMA-5136-FM-WY	6,860	0%	Mandatory	936	0/0	0/2

# Joint Preliminary Damage Assessments



	Region State / Location		Event	IA/PA	Number of	Start – End	
					Requested	Complete	
	V	WI	Severe Storms & Flooding July 11-12, 2016	PA	8 counties 2 tribes	0 0	7/25 – TBD

## Disaster Requests & Declarations



Declaration Requests in Process	Declaration Requests in Process						
2	Date Requested	0	0				
MT – DR Tornado	July 20, 2016						
KS – DR Severe Storms, Tornadoes, and Flooding	July 21, 2016						

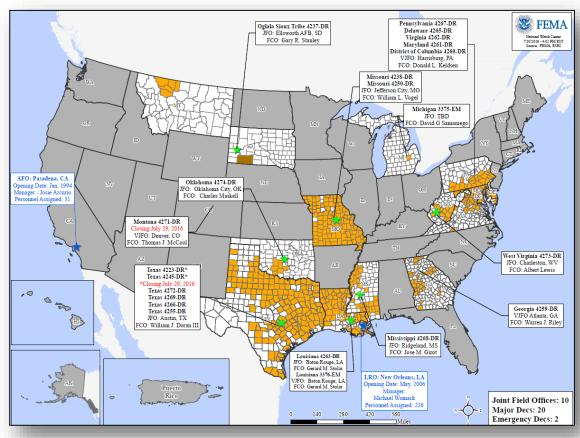
#### Disaster Amendments



Amendment	Effective Date	Action
Amendment No. 6 to FEMA-4272-DR-TX	July 25, 2016	Adds 9 counties for Public Assistance

# Open Field Offices as of July 26, 2016





#### FEMA Readiness - Deployable Teams & Assets



						Dep	loyable	Teams & Assets																	
Resource	Status	Total	FMC Available																		Partially Available	Not Available	Detailed, Deployed, Activated	Comments	Rating Criterion
FCO		37	11	30%	0	2	24		OFDC Readiness: FCO Green Yellow Red Type 1 3+ 2 1																
FDRC		9	2	22%	0	1	6		Type 2 4+ 3 2 Type 3 4 3 2  FDRC 3 2 1																
US&R		28	26	93%	1	0	1	NJ-TF1 Partially Mission Capable PA-TF1 Red NMC for Federal Service (tasked locally for DNC operations through July 29)	Green = Available/FMC     Yellow = Available/PMC     Red = Out-of-Service     Blue = Assigned/Deployed																
National IMAT		3	3	100%	0	0	0	West: Primary (On Call)	Green: 3 available     Yellow: 1-2 available     Red: 0 avail (Individual N-IMAT red if 50% of Section Chiefs and/or Team Leader is unavailable for deployment.)																
Regional IMAT		13	7	54%	0	0	6	Deployed: Region I: WV (4273-WV) Region III: WV (4273-WV) Region IV: Team 1 to WV (4273-WV) Region VI: Team 1 to TX (4266-TX) Region VII: TX (4272-TX) Region IX: Team 2 demobilizing from to HI (TS Darby)	Green: >6 teams available Yellow: 4 - 6 teams available Red: < 4 teams available  R-IMAT also red if TL Ops/Log Chief is unavailable & has no qualified replacement																
MERS Teams		18	16	85%	0	0	2	Deployed: Denton: 2 teams to TX (4272-TX) Frederick: 1 Team to Harrisburg, PA (in support of DNC)	Green = >66% available     Yellow = 33% to 66% available     Red = <33% available																

#### MERS Availability Summary



MERS Availability Summary  as of 7/26/2016								
Legend	> 66%	< 66%	& > 33%	< 33%				
	Personnel Availabil	ty	Equip	ment Availability	% Deployed			
Bothell MERS	89%			100%	2%			
Denton MERS	57%	57% 69%			36%			
Denver MERS	98%			0%				
Frederick MERS	74%			21%				
Maynard MERS	78%			100%	0%			
Thomasville MERS	94%		100%		2%			
Disaster Emergency Communications Division								
Overall MERS Availability	77%			93%	15%			

#### FEMA Readiness - National & Regional Teams

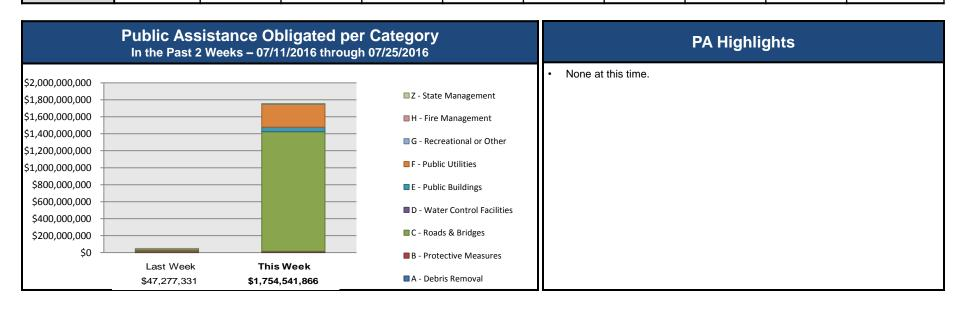


	National/Regional Teams												
Resource	Status	Status Total FMC Partially Available								Not Available	Status	Comments	Rating Criterion
NWC		5	5	100%	0	0	Activated	Enhanced Watch for DNC (3:00 p.m. to 12:00 a.m.)					
NRCC		2	2	100%	0	0	Not Activated						
HLT		1	1	100%	0	0	Activated		• Green = FMC • Yellow = PMC				
DEST							Not Activated		• Red = NMC				
RRCCs		10	10	100%	0	0	Activated	Region III to Level III for DNC					
RWCs/MOCs		10	10	100%	0	0	Not Activated						

### Public Assistance Grant Program



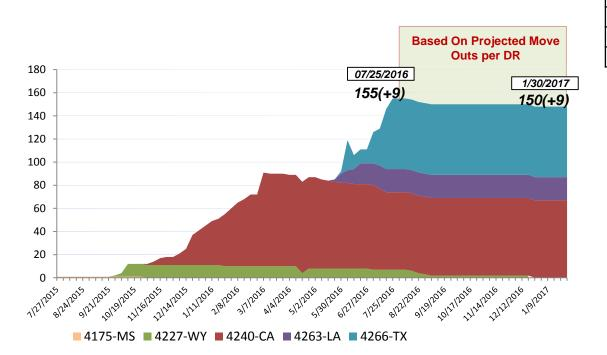
				ed ) EDT						
	Emergen	cy Work			Permanent Work					
PA Category	A - Debris Removal	- Debris Removal B - Protective Measures C - Roads & Bridges D - Water Control Facilities E - Public Buildings F - Public Utilities G - Recreational or Other					H - Fire Management	Z - State Management	Total	
Number Of PWs Obligated	38	118	151	10	34	44	27	0	1	423
Federal Share Obligated	\$4,035,918	\$11,792,213	\$1,409,138,078	\$84,952	\$52,161,408	\$0	\$78,605	\$1,754,541,866		



### **Direct Housing**



Total Households in FEMA Direct Housing per State Past Year per Week, 7/27/2015 – 7/25/2016, Projected to 1/30/2017 There are currently 155 Households Occupying 155Temporary Units



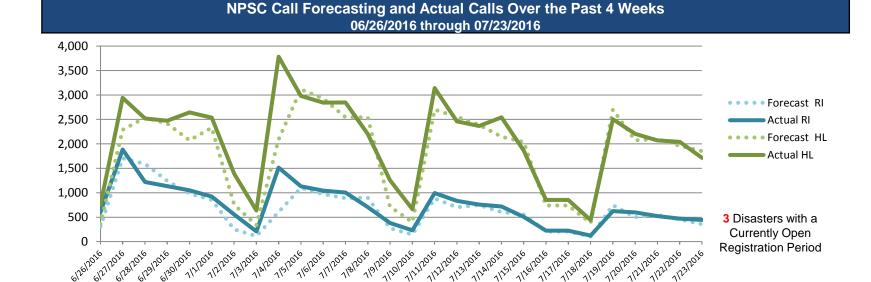
DR	IA Declaration Date	Program End Date	Current # of Households in Direct Housing (Weekly Change)
4227-WY	7/7/2015	1/7/2017	7 (0)
4240-CA	9/22/2015	3/22/2017	67(0)
4263-LA	3/13/2016	9/13/2017	20(0)
4266-TX	3/19/2016	9/19/2017	61(+9)



### **NPSC** Activity



NPSC Call Activity in the Past Week 7/17/2016 through 7/23/2016									
Call Type Projected Calls Actual Calls Average Speed of Answer Maximum Delay Time									
Registration Intake:	1,374	1,517	0:00	3:08					
Helpline:	7,344	7,379	:12	11:24					
Combined:	8,718	8,896	:12	11:24					

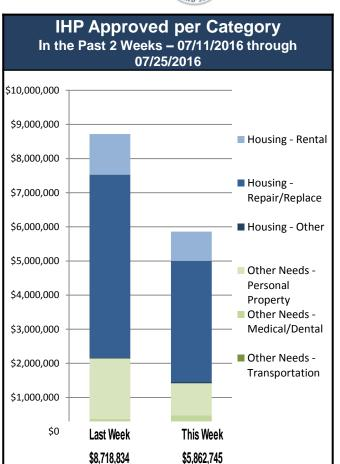


71412016 71512016 71612016

# Individual Assistance Activity



	Individuals and	Households P	rogram Activity	As Of: 7/25	/16
		In Pas	t 7 Days	Cumulative	
		Applicants Approved	Amount Approved	Applicants Approved	Amount Approved
	4269-TX Declared 04-25-2016 End Of Reg Period 07-29-2016				
Open Registration Period	Housing Assistance	139	\$551,253.25	8,475	\$42,098,249.15
	Other Needs Assistance	124	\$418,412.36	4,889	\$15,579,743.95
	Total IHP	\$969,665.61		\$57,677,993.10	
	4272-TX Declared 06-11-2016 End Of Reg Period 08-10-2016				
	Housing Assistance	237	\$917,677.01	4,849	\$29,898,592.82
	Other Needs Assistance	147	\$414,696.13	1,774	\$5,011,061.68
	Total IHP	\$1,332,373.14		\$34,909,654.50	
	4273-W\	/ Declared 06-25-20	016 End Of Reg Period	1 08-24-2016	
	Housing Assistance	437	\$2,524,540.25	4,014	\$28,785,452.62
	Other Needs Assistance	133	\$503,408.32	1,389	\$5,249,246.41
	Total IHP	\$3,027,948.57		\$34,034,699.03	
Other IHP Active	10 Declarations IHP Programmatically Open - Closed Registration *				
	Housing Assistance	136	\$455,876.58		
	Other Needs Assistance	35	\$76,880.78		
	Total IHP	\$532,757.36			
		<del>, , , , , , , , , , , , , , , , , , , </del>			
	Total IHP Approved in Past Week	\$5,862	2,744.68		





FEMA's mission is to support our citizens and first responders to ensure that as a nation we work together to build, sustain, and improve our capability to prepare for, protect against, respond to, recover from, and mitigate all hazards.