The Disaster Center is dedicated to the idea that disaster mitigation is cost effective and individuals pursuing their own interest are the greatest potential force for disaster reduction.

Please consider making a small donation to the Disaster Center



When disaster mitigation is cost effective, we are on the road to bringing disasters to an end.



FEMA

Daily Operations Briefing

Friday, May 20, 2016

8:30 a.m. EDT

Significant Activity: May 20-21



Significant Events: None

Significant Weather:

- Rain and thunderstorms Sierras and Southern California; Southwest, Southern Plains and from the Southeast to the Ohio Valley, Mid-Atlantic and Northeast
- Rain and snow Central/Southern Rockies and portions of the Southwest
- Rain Central Plains to the Middle/Upper Mississippi Valley to the Great Lakes and Northeast
- Flash Flooding Southeastern TX, Lower Mississippi Valley
- Elevated Fire Weather Areas None
- Red Flag Warnings None
- Space Weather None observed past 24 hours; G1 magnetic storms predicted next 24 hours

Tropical Activity: No activity affecting the U.S. or its Territories

Earthquake Activity: No significant activity

Declaration Activity: None

Hurricane Preparedness Week May 15-21, 2016

Identify your trusted sources of information for a hurricane event:

- NOAA's National Hurricane Center and Central Pacific Hurricane Center are your official sources for hurricane forecasts and the issuance of hurricane watches and warnings
- Your local NOAA National Weather Service forecast office provides information regarding expected impacts from the storm for your area
- Emergency managers will make the decisions regarding evacuation
- Media outlets will broadcast information to you

https://www.ready.gov/make-a-plan



THINGS TO KNOW ABOUT

WHERE TO GET HURRICANE INFO











Television - Tune in to your trusted local news source.





Phone - Access mobile.weather.gov on your mobile phone and get Wireless Emergency Alerts.





Radio - Receive forecast information and news on your NOAA Weather Radio.





Social Media - Follow official government agencies, trusted media partners, and share critical info with friends and family.





Computer - Access information from weather.gov, ready.gov and flash.org.

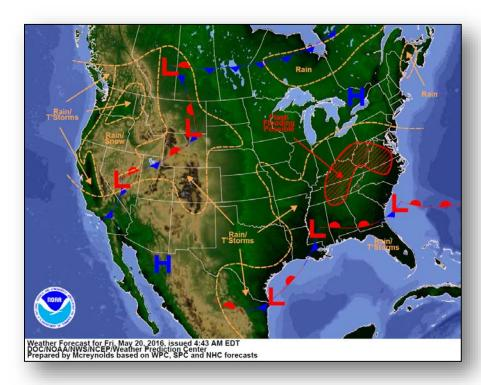


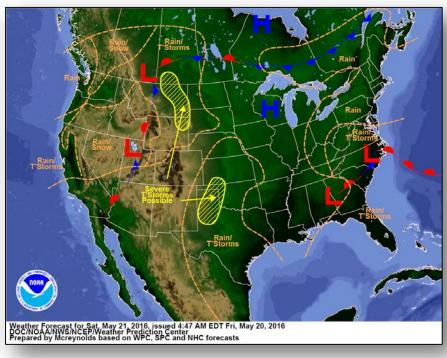


For more Hurricane Safety Information, visit weather.gov/hurricanesafety

National Weather Forecast



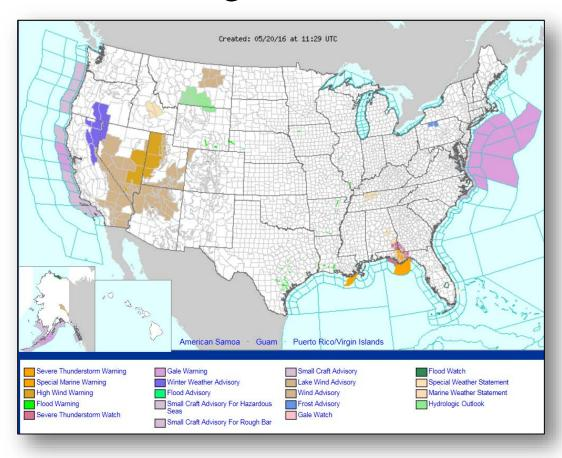




Today Tomorrow

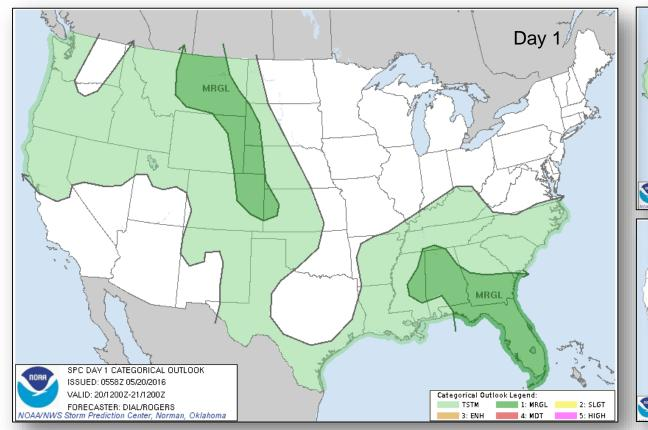
Active Watches/Warnings

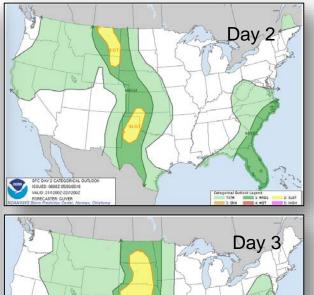




Severe Weather Outlook: Days 1-3







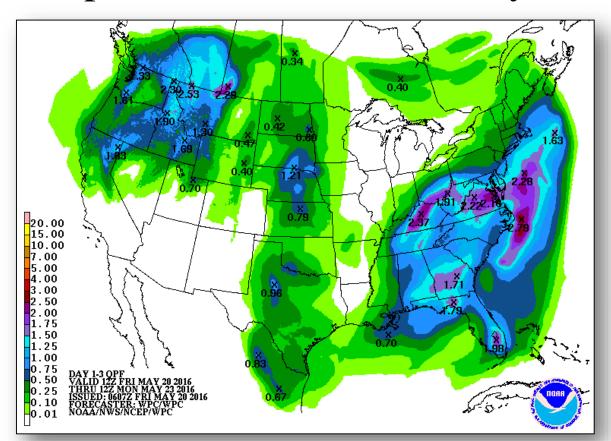


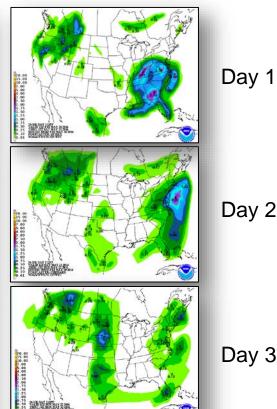
Precipitation Forecast, 1-3 Day



Day 2

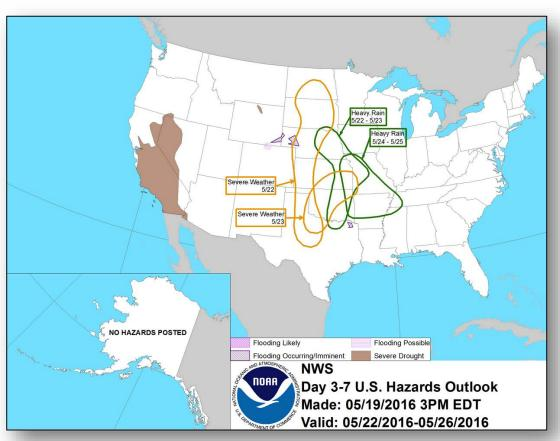
Day 3





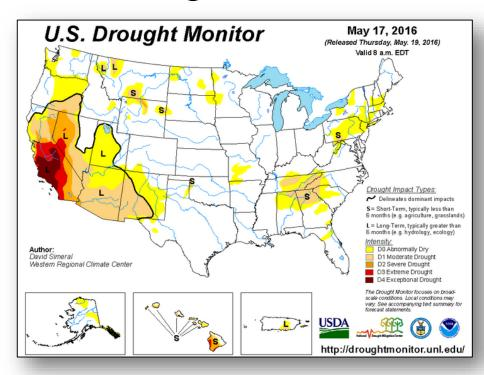
Hazard Outlook May 22-26

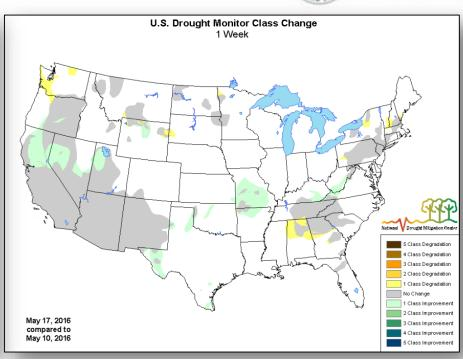




U.S. Drought Monitor









Space Weather



	Past 24 Hours	Current	Next 24 Hours
Space Weather Activity	None	None	Minor
Geomagnetic Storms	None	None	G1
Solar Radiation Storms	None	None	None
Radio Blackouts	None	None	None





Disaster Amendments



Amendment	Effective Date	Action		
Amend No. 6 to FEMA-4268-DR-MS	May 19, 2016	Adds two counties for Public Assistance		
Amend No. 2 & 3 to FEMA-4238 & 4250-DR-MO	May 19, 2016	Changes FCO to William L. Vogel		

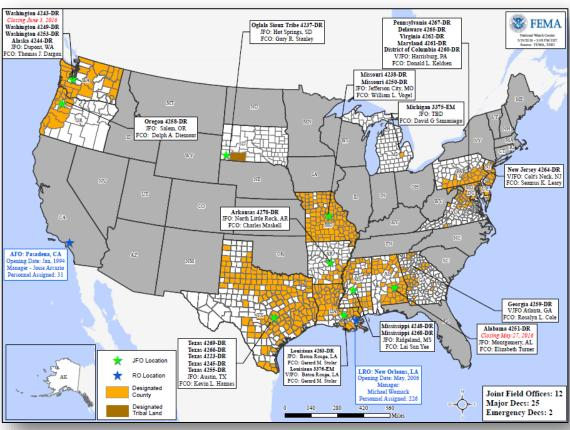
Disaster Requests & Declarations



Declaration Requests in Process	Requests APPROVED (since last report)	Requests DENIED (since last report)	
4	Date Requested	0	1
Virginia – (Appeal) DR for Severe Storm and Tornadoes	April 29, 2016		Denied May 19, 2016
Los Coyotes Band of Cahuilla and Cupeno Indians – DR for Severe Storm and Flooding	May 10, 2016		
Montana – DR for Severe Winter Storm and Straight-line winds April 15-16, 2016	May 12, 2016		
Mississippi – DR for Severe Storms and Flooding April 28, 2016 – May 2, 2016	May 13, 2016		
Louisiana – (Appeal) DR for Flooding	May 13, 2016		

Open Field Offices as of May 20, 2016





Joint Preliminary Damage Assessments



Region	State /	Event	IA/PA	Number of	Start – End	
	Location	Lvent		Requested	Complete	Otart – Liid
VI	ОК	Severe Storms, Flooding, Tornadoes, and Straight- Line Winds (May 9, 2016 – continuing)	IA	3	2	5/18 – TBD
VIII WY	MA	Flooding	IA	3	3	5/16 – 5/17
	VVT	(May 6, 2016 – continuing)	PA	3	0	TBD

FEMA Readiness – Deployable Teams/Assets



Deployable Teams/Assets											
Resource	Status	Total FMC Available						Not Available	Detailed, Deployed, Activated	Comments	Rating Criterion
FCO		33	16	48%	0	1	16		OFDC Readiness: FCO Green Yellow Red Type 1 3+ 2 1		
FDRC		9	4	44%	0	0	5		Type 2 4+ 3 2 Type 3 4 3 2 FDRC 3 2 1		
US&R		27	27	100%	0	0	0		Green = Available/FMC Yellow = Available/PMC Red = Out-of-Service Blue = Assigned/Deployed		
National IMAT		3	3	100%		0	0		Green: 3 available Yellow: 1-2 available Red: 0 avail (Individual N-IMAT red if 50% of Section Chiefs and/or Team Leader is unavailable for deployment.)		
Regional IMAT		13	10	77%	0	0	3	Deployed: RV to MI (3375-MI) RVI Team 1 to TX (4266-TX); Team 2 to LA (4263-LA)	Green: >6 teams available Yellow: 4 - 6 teams available Red: < 4 teams available R-IMAT also red if TL Ops/Log Chief is unavailable & has no qualified replacement		
MERS Teams		18	16	89%	0	0	2	Deployed: Denton: 2 teams to TX	Green = >66% available Yellow = 33% to 66% available Red = <33% available		

FEMA Readiness – National/Regional Teams



	National/Regional Teams										
Resource	Status	Total	FMC Available				Status	Comments	Rating Criterion		
NWC		5	5	100%	0	0	Watch / Steady state				
NRCC		2	344	89%	0	44	Not Activated				
HLT		1	N/A	N/A	0	0	Not Activated		• Green = FMC • Yellow = PMC		
DEST							Not Activated		• Red = NMC		
RRCCs		10	10	100%	0	0	Not Activated				
RWCs/MOCs		10	10	100%	0	0	Not Activated				



FEMA's mission is to support our citizens and first responders to ensure that as a nation we work together to build, sustain, and improve our capability to prepare for, protect against, respond to, recover from, and mitigate all hazards.