The Disaster Center is dedicated to the idea that disaster mitigation is cost effective and individuals pursuing their own interest are the greatest potential force for disaster reduction.

Please consider making a small donation to the Disaster Center



When disaster mitigation is cost effective, we are on the road to bringing disasters to an end.



# FEMA

# **Daily Operations Briefing**

Saturday, September 14, 2019 8:30 a.m. EDT

# National Current Operations & Monitoring



#### **Significant Incidents or Threats:**

Heavy rain and flash flooding possible – Southwest; Upper Mississippi Valley

#### **Tropical Activity:**

- Atlantic:
  - Tropical Storm Humberto
  - Disturbance 1: Low (10%); Disturbance 2: Medium (60%); Disturbance 3: Low (near 0%); Disturbance
     4: Low (30%)
- Eastern Pacific:
  - Tropical Storm Kiko
  - Disturbance 1: Medium (50%); Disturbance 2: Medium (50%)
- Central Pacific:
  - Disturbance 1: Low (20%); Disturbance 2: Low (20%)
- Western Pacific: No activity affecting U.S. interests

#### **Declaration Activity:**

- Request for Major Disaster Declaration Arkansas
- Request for Major Disaster Declaration North Carolina
- Major Disaster Declaration approved Arkansas

### Tropical Outlook – Atlantic

#### **Tropical Storm Humberto** (Advisory #7 as of 5:00 a.m. EDT)

- 170 miles E of Freeport, Grand Bahama Island
- Moving NW at 7 mph
- Maximum sustained winds of 40 mph
- Tropical storm force winds extend 90 miles
- Expected to become a hurricane by Sunday night

#### Disturbance 1 (as of 8:00 a.m. EDT)

- 950 miles east of the Lesser Antilles
- Formation chance through 48 hours: Low (0%)
- Formation chance through 5 days: Low (10%)

#### Disturbance 2 (as of 8:00 a.m. EDT)

- 650 hundred miles SW of the Cabo Verde Islands
- Tropical depression could form early next week
- Formation chance through 48 hours: Low (20%)
- Formation chance through 5 days: Medium (60%)

#### Disturbance 3 (as of 8:00 a.m. EDT)

- Has merged with the easternmost tropical wave mentioned above (#2)
- Formation chance through 48 hours: Low (near 0%)
- Formation chance through 5 days: Low (near 0%)

#### Disturbance 4 (as of 8:00 a.m. EDT)

- Located over the eastern Gulf of Mexico
- Formation chance through 48 hours: Low (near 10%)
- Formation chance through 5 days: Low (30%)







l Warnings:

Hurricane Trop Stm Hurricane Trop Stm Hurricane Trop Stm

Current wind extent:

Potential track area:

Watches:

# Tropical Outlook – Eastern Pacific



#### **Tropical Storm Kiko** (Advisory #8 as of 5:00 a.m. EDT)


- 605 miles SW of the southern tip of the Baja California, Mexico
- Moving WNW at 9 mph
- Maximum sustained winds of 50 mph
- Tropical storm force winds extend 70 miles
- Expected to be at or near hurricane strength by the end of the weekend

#### **Disturbance** (as of 8:00 a.m. EDT)

- 500 miles SSW of Acapulco, Mexico
- Tropical depression could form by the middle of next week
- Formation chance through 48 hours: Low (10%)
- Formation chance through 5 days: Medium (50%)

#### Disturbance 2 (as of 8:00 a.m. EDT)

- A few hundred miles south of the coast of Guatemala
- Tropical depression could form by the middle of next week
- Formation chance through 48 hours: Low (10%)
- Formation chance through 5 days: Medium (50%)





# Tropical Outlook – Central Pacific

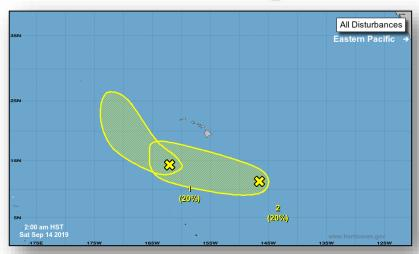


#### Disturbance 1 (as of 8:00 a.m. EDT)

- 500 miles S of Honolulu, Hawaii
- Slowly moving NW
- Formation chance through 48 hours: Low (10%)
- Formation chance through 5 days: Low (20%)

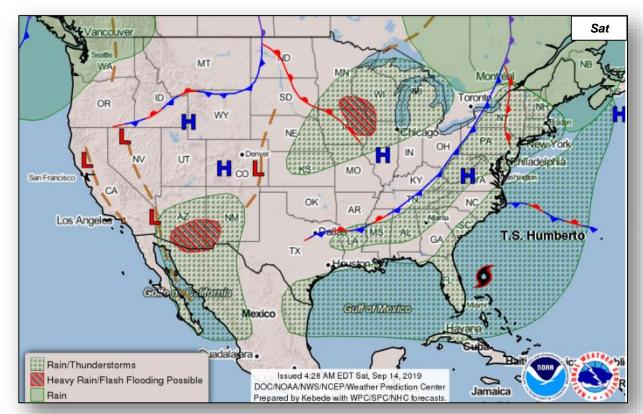
#### Disturbance 2 (as of 8:00 a.m. EDT)

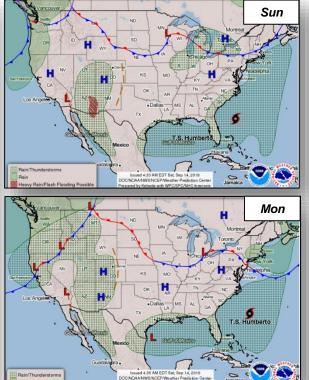
- Located 900 miles SE of the Big Island of Hawaii
- Moving WNW
- Formation chance through 48 hours: Low (10%)
- Formation chance through 5 days: Low (20%)



### National Weather Forecast

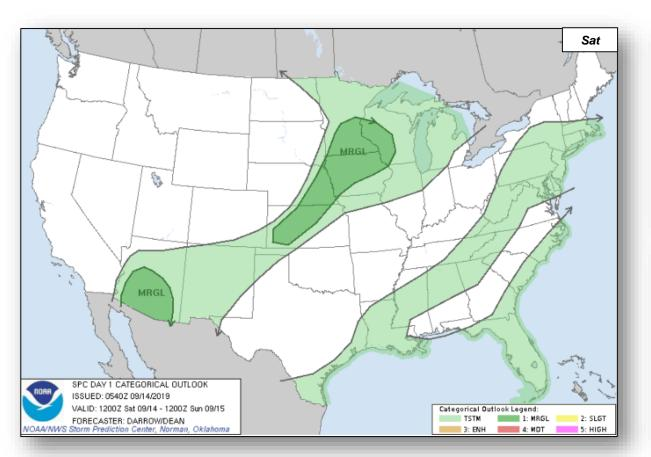


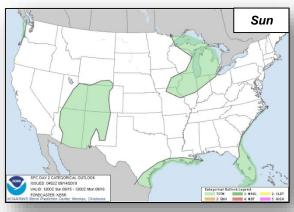


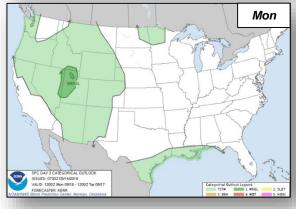


### Severe Weather Outlook



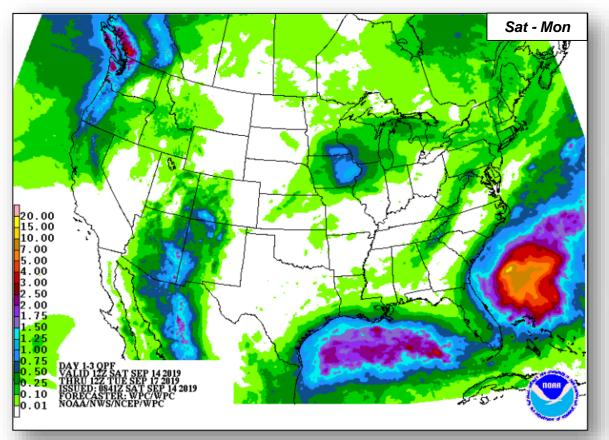


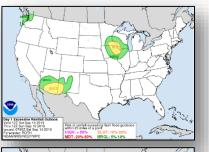




# **Precipitation Forecast**











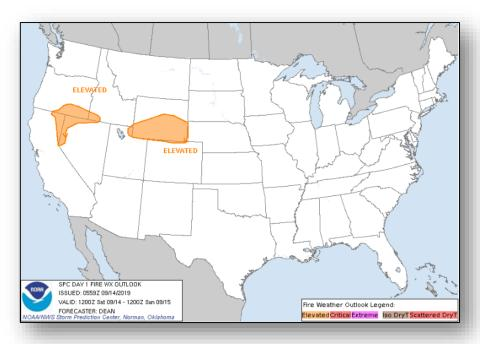
Sat

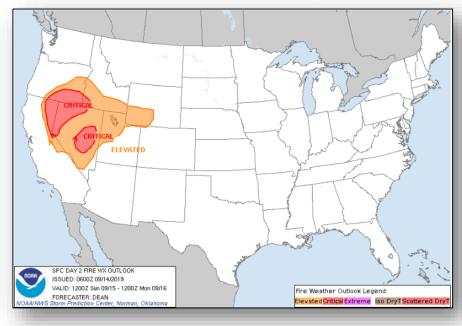
Sun

Mon

### Fire Weather Outlook



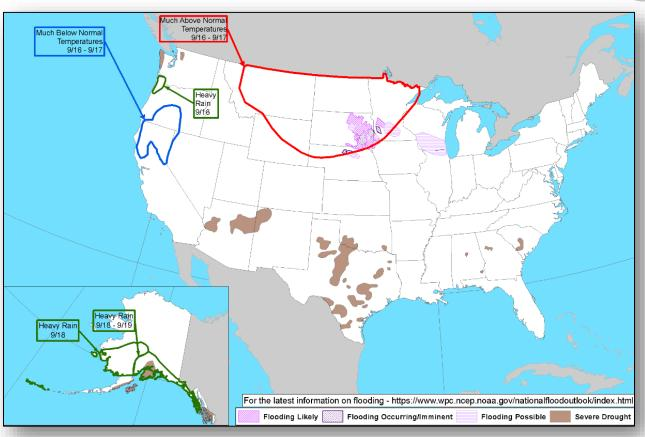




Today Tomorrow

# Hazards Outlook – Sep 16-20



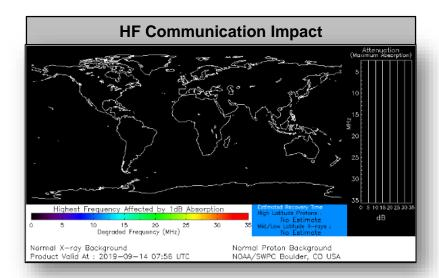



# Space Weather



	Space Weather Activity	Geomagnetic Storms	Solar Radiation	Radio Blackouts
Past 24 Hours	None	None	None	None
Next 24 Hours	None	None	None	None

For further information on NOAA Space Weather Scales refer to: http://www.swpc.noaa.gov/noaa-scales-explanation





# Joint Preliminary Damage Assessments



Region	State / Location	Event	IA/PA	Number of Counties		Start – End	
Region		Event		Requested	Completed	Start – Enu	
	NC	Tropical Cyclone Dorian Aug 30, 2019	IA	0	0	N/A	
	NC		PA	24	6 (+2)	9/10 – TBD	
IV	IV SC	Tropical Cyclone Dorian		0	0	N/A	
SC SC	30	Aug 30, 2019	PA	15	10 (+1)	9/9 – TBD	
	FL	Tropical Cyclone Dorian	IA	0	0	N/A	
Ľ	Aug 30, 2019	PA	12	0	9/9 – TBD		
VI L	LA*	Tropical Storm Barry	IA	0	0	N/A	
	LA	Jul 10-15, 2019	PA	2 (+1)	0	9/10 – TBD	

<sup>\*</sup> Incldues Coushatta Tribal Nation

# **Declaration Approval**

**FEMA** 

**Declaration:** FEMA-4460-DR-Arkansas

Requested: Aug 15

Approved: Sept 13, 2019

**Incident:** Severe storms, straight-line winds,

tornadoes and flooding

Incident Period: Jun 23-24, 2019

#### **Provides:**

PA Only: 3 counties

Hazard Mitigation: All areas within the state

FCO: Jerry S. Thomas



# **Declaration Request**

**Declaration:** Major Disaster – Arkansas

Requested: Sep 12, 2019

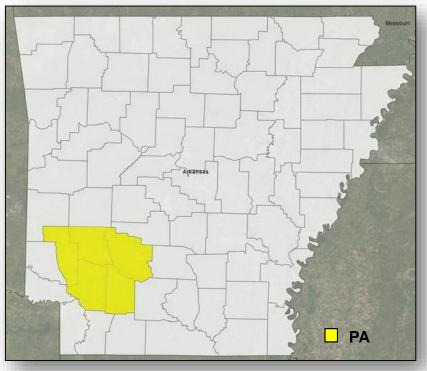
**Incident:** Severe storms and flooding **Incident Period:** July 14-17, 2019

#### Includes:

• PA Only: 5 counties

Hazard Mitigation: All areas within the state





# **Declaration Request**

FEMA

**Declaration:** Major Disaster – North Carolina

Requested: Sep 13, 2019

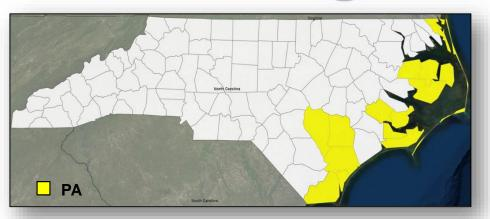
**Incident:** Hurricane Dorian

Incident Period: September 1-9, 2019

Includes:

• PA Only: 13 counties

Hazard Mitigation: All areas within the state



# Declaration Requests in Process – 8

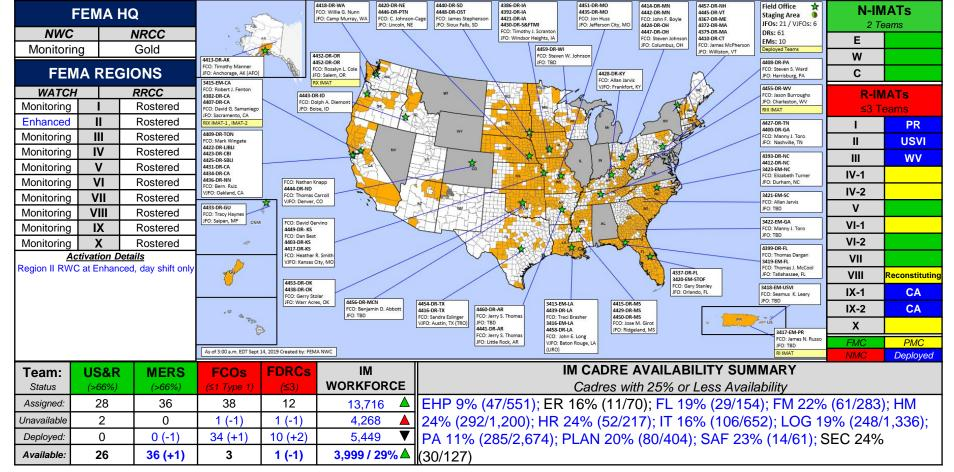


State / Tribe / Territory – Incident Description		IA	PA	НМ	Requested
LA – Flooding	DR		Х	Χ	Aug 15
AR - Severe Storms, Straight-line Winds, Tornadoes, and Flooding - APPROVED (Sep 13)			Х	Χ	Aug 15
SD (+2 Tribes*) - Severe Storms, Tornadoes, and Flooding			Х	Χ	Aug 19
SD (+2 Tribes**) - Severe Winter Storms and Flooding			Х	Χ	Aug 28
IL – Severe storms and Flooding	DR	Χ	Х	Χ	Aug 28
SC - Hurricane Dorian			Х	Χ	Sep 5
SD – Severe Storms, Tornadoes, and Flooding			Х	Χ	Sep 10
AR – Severe Storms and Flooding	DR		X	X	Sep 12
NC – Hurricane Dorian	DR		X	Χ	Sep 13

<sup>\*</sup> Cheyenne River Reservation and the Lower Brule Indian Reservation
\*\* Cheyenne River Reservation and the Rosebud Indian Reservation

# FEMA Common Operating Picture







# FEMA's mission is helping people before, during, and after disasters.