The Disaster Center is dedicated to the idea that disaster mitigation is cost effective and individuals pursuing their own interest are the greatest potential force for disaster reduction.

Please consider making a small donation to the Disaster Center



When disaster mitigation is cost effective, we are on the road to bringing disasters to an end.



FEMA Daily Operations Briefing Sunday, August 18, 2019 8:30 a.m. EDT

National Current Operations & Monitoring



Significant Incidents or Threats:

- Severe thunderstorms possible Ohio Valley to the Great Lakes
- Heavy rain and localized flooding Portions of Florida

Tropical Activity:

- Atlantic:
 - Disturbance 1: Low (30%)
- Eastern Pacific:
 - Disturbance 1: High (90%)
 - Disturbance 2: Medium (40%)
 - Disturbance 3: Low (10%)
- · Central Pacific: No new tropical cyclones expected in the next five days
- Western Pacific: No activity affecting U.S. interests

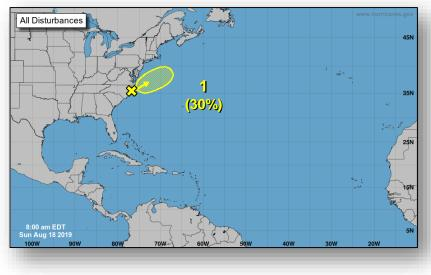
Declaration Activity: None

Tropical Outlook – Atlantic



Disturbance 1 (as of 8:00 a.m. EDT)

- Located along the NC coast
- Forecast to produce heavy rainfall with a threat for flash flooding near the coasts of SC, and NC
- Formation chance through 48 hours: Low (30%)
- Formation chance through 5 days: Low (30%)



Current Disturbances & 5 Day Cyclone Formation: 🔀 < 40% 🗱 40-60% 🗱 > 60%	Potential track area:	Watches:	Warnings:	Current wind extent:
Tropical / Sub-Tropical Cyclone: ODepression 🧕 Storm 🗲 Hurricane 😣 Post-Tropical Cyclone / Remnants	🛆 Day 1-3 🗶 Day 4-5	Hurricane Trop Stm	Hurricane Trop Stm	Hurricane Trop Stm

Tropical Outlook – Eastern Pacific



Disturbance 1 (as of 8:00 a.m. EDT)

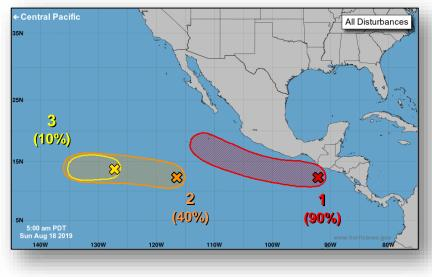
- Few hundred miles SSW of the coast of Guatemala
- Moving WNW at 10 mph
- A tropical depression is likely to form early this week
- Formation chance through 48 hours: Medium (50%)
- Formation chance through 5 days: High (90%)

Disturbance 2 (as of 8:00 a.m. EDT)

- 900 miles SSW of southern tip of Baja California Peninsula, Mexico
- Moving W to WNW at 5-10 mph
- Formation chance through 48 hours: Low (20%)
- Formation chance through 5 days: Medium (40%)

Disturbance 2 (as of 8:00 a.m. EDT)

- 1,300 miles WSW of southern tip of Baja California Peninsula, Mexico
- Formation chance through 48 hours: Low (10%)
- Formation chance through 5 days: Low (10%)



		Watches:	Warnings:	Current wind extent:
Tropical / Sub-Tropical Cyclone: 🔾 Depression 🧕 Storm 🗲 Hurricane 😣 Post-Tropical Cyclone / Remnants	🛆 Day 1-3 🎑 Day 4-5	Hurricane Trop Stm	Hurricane Trop Stm	Hurricane Trop Stm

Tropical Outlook – Central Pacific

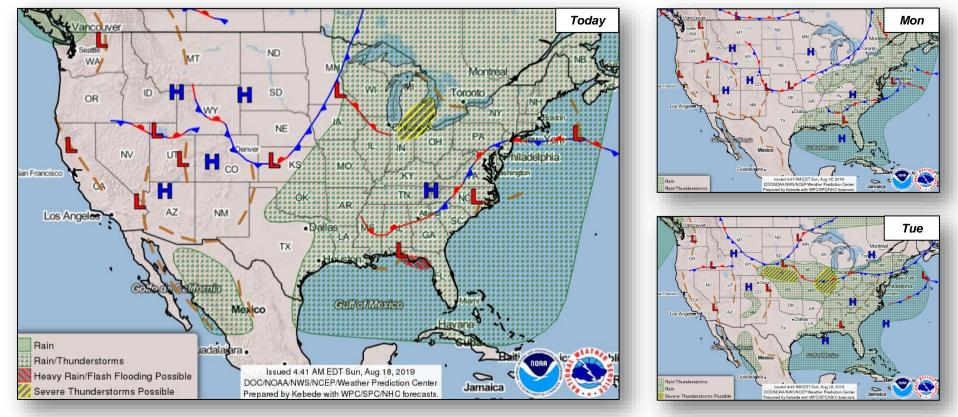




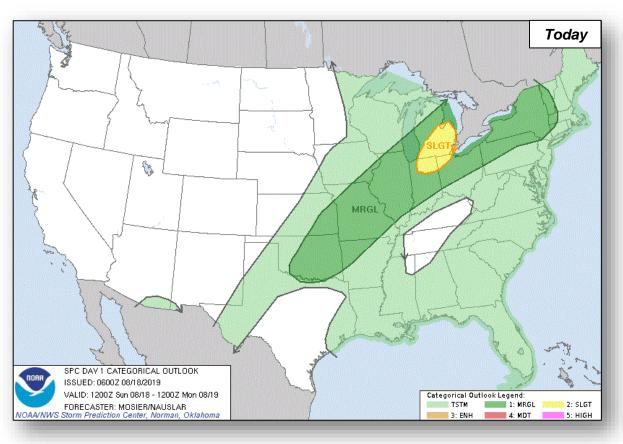
	Potential track area:	Watches:	Warnings:	Current wind extent:
Tropical / Sub-Tropical Cyclone: ODepression Storm Hurricane Post-Tropical Cyclone / Remnants	Day 1-3 💽 Day 4-5	Hurricane	Trop Stm Hurricane Trop Stm	Hurricane Trop Stm

National Weather Forecast

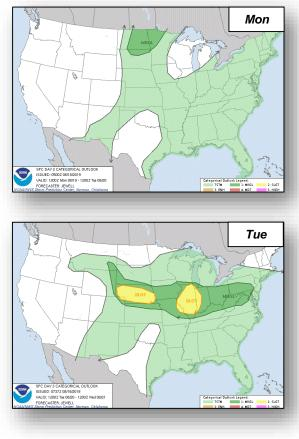




Severe Weather Outlook

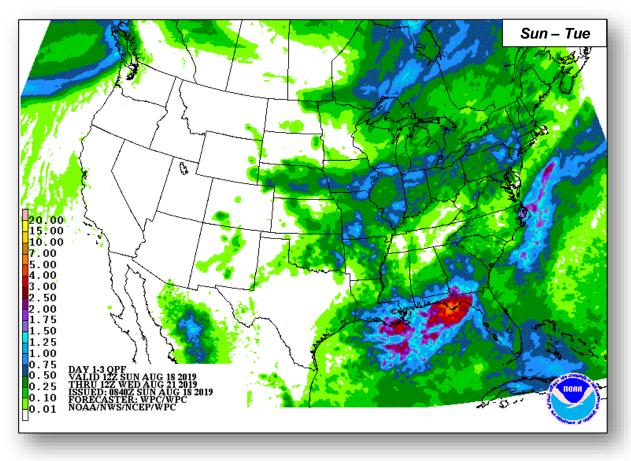


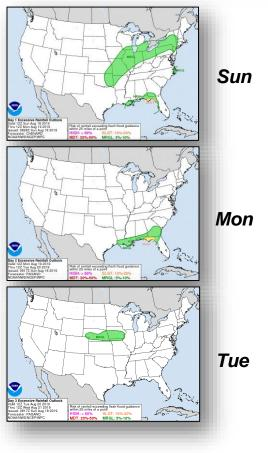




Precipitation Forecast

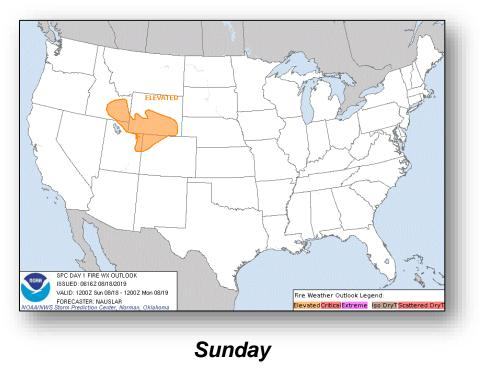


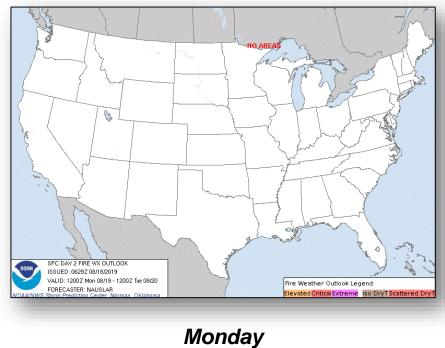




Fire Weather Outlook

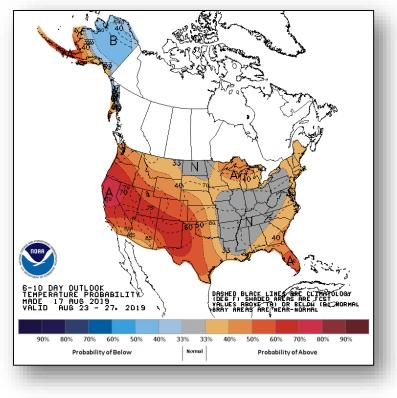




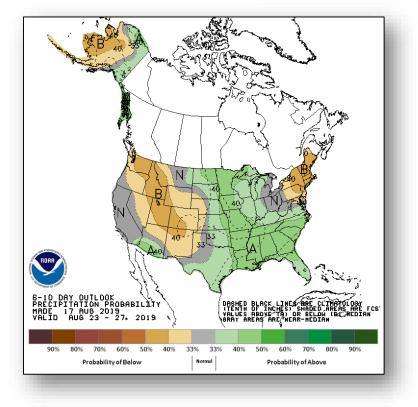


Long Range Outlooks – Aug 23-27





6-10 Day Temperature Probability

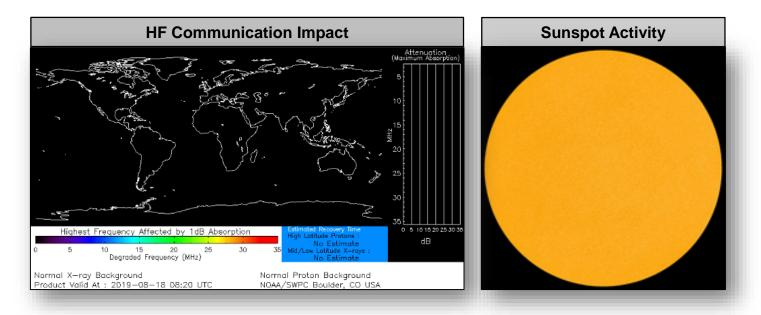


6-10 Day Precipitation Probability

Space Weather



	Space Weather Activity	Geomagnetic Storms	Solar Radiation	Radio Blackouts		
Past 24 Hours	None	None	None	None		
Next 24 Hours	None	None	None	None		
For further information on NOAA Space Weather Scales refer to: http://www.swpc.noaa.gov/noaa-scales-explanation						



Joint Preliminary Damage Assessments



Region State /		Event	IA/PA	Number o	Start – End		
Region	Location Event			Requested	Completed	Start – Enu	
п	NY	Severe Rain Storm	IA	0	0	N/A	
		Jun 30	PA	2	0	8/13 – TBD	
		Severe Weather and Flooding	IA	0	0	N/A	
	III VA Jul 8	PA	4	0	8/20-TBD		
		Severe Storms and Flooding	IA	22	11 (+1)	8/12 – TBD	
V	V IL Feb 24 – Jul 3		PA	31	31	7/29 – 8/15	
	<u> </u>	SD SD	IA	0	0	N/A	
VIII	50		PA	9	9 (+9)	8/14 – <mark>8/16</mark>	

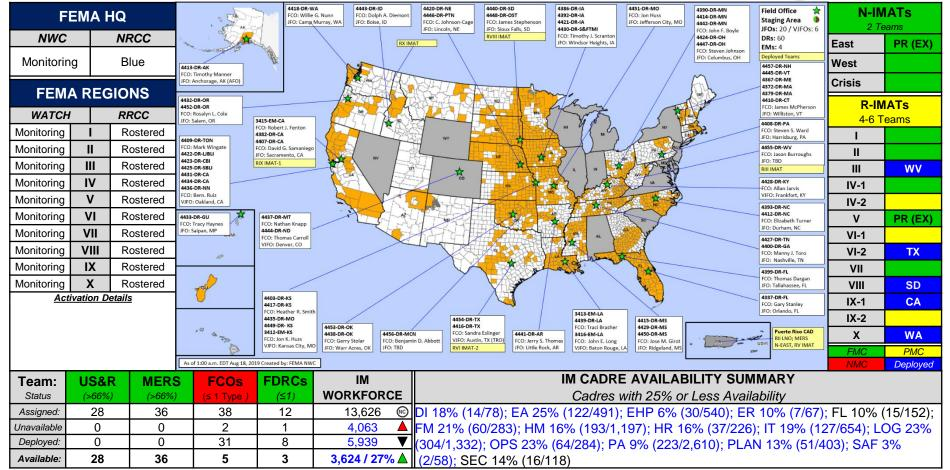
Declaration Requests in Process – 2



State / Tribe / Territory – Incident Description	Туре	IA	ΡΑ	НМ	Requested
LA – Hurricane Barry	DR		Х	Х	Aug 14
LA – Flooding	DR		Х	Х	Aug 15

FEMA Common Operating Picture







FEMA's mission is helping people before, during, and after disasters.

Click here to subscribe to this briefing.