The Disaster Center is dedicated to the idea that disaster mitigation is cost effective and individuals pursuing their own interest are the greatest potential force for disaster reduction.

Please consider making a small donation to the Disaster Center



When disaster mitigation is cost effective, we are on the road to bringing disasters to an end.



FEMA

Daily Operations Briefing

Sunday, July 28, 2019

8:30 a.m. EDT

National Current Operations & Monitoring



Significant Incidents or Threats:

- Mile Post 97 Fire OR
- North Hills Fire MT
- Heavy rain/flash flooding possible Northern Plains to the Great Lakes

Tropical Activity:

- Atlantic: No new tropical cyclones expected during the next five days
- Eastern Pacific:
 - Tropical Storm Erick
 - Disturbance 1: High (90%)
- Central Pacific: TS Erick expected to enter this basin on Tuesday
- Western Pacific: No activity affecting U.S. interests

Declaration Activity:

- Approval: FMAG Mile Post 97 Fire Oregon
- Approval: FMAG North Hills Fire Montana

Mile Post 97 Fire – OR



Fire Name	FMAG#	Acres Percent Evacuations			Fatalities				
(County, ST)	FWAG #	Burned	Contained	(Residents)	Threatened	Damaged	Destroyed	Injuries	
Mile Post 97 (Douglas, OR)	XXXX-FM-OR	8,878	5%	M: None V: None	586 homes	None	None	0 / 1	

Evacuations: M = Mandatory / V = Voluntary

Situation:

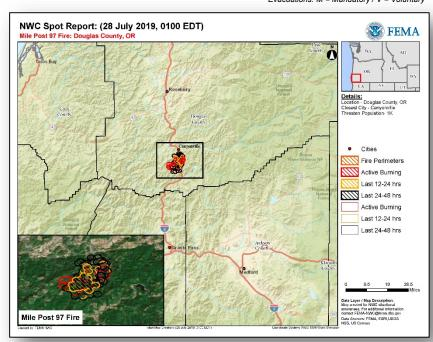
- Began Jul 24
- Burning south of Canyonville, OR (pop. 2k) on federal, state, private, and tribal land
- Threatens subdivisions in Azalea and Canyonville (combined pop: 1k)

State / Local Response:

- OR EOC at Normal Operations
- Evacuation warnings issued for affected communities

FEMA / Federal Response:

- FMAG approved on Jul 27
- FEMA Region X and NWC continue to monitor



North Hills Fire – MT



Fire Name	FMAG#	Acres	Acres Percent Evacuations Structures		Fatalities				
(County, ST)	FWAG #	Burned	Contained	(Residents)	Threatened	Damaged	Destroyed	Injuries	
North Hills (Lewis and Clark, MT)	XXXX-FM-MT	5,000	0%	M: 500 V: None	400 homes	None	None	0/0	

Evacuations: M = Mandatory / V = Voluntary

Situation:

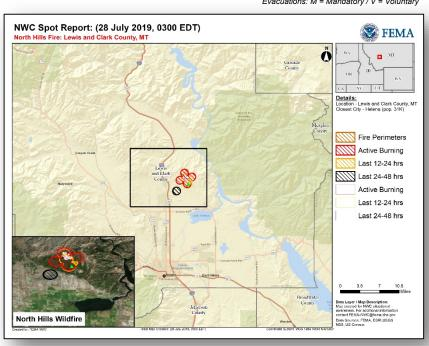
- Began Jul 26
- Burning on federal, state, and private land, 2.5 miles north of Helena, MT (pop. 31k)
- Threatens two subdivisions, Hauser Hydroelectric Dam, and major electrical transmission lines

Impacts: One shelter open / unknown number of occupants

State / Local Response: MT EOC at Normal Operations

FEMA / Federal Response:

- FMAG approved on Jul 28
- FEMA Region VIII and NWC continue to monitor



Tropical Outlook – Eastern Pacific

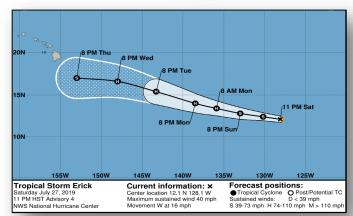


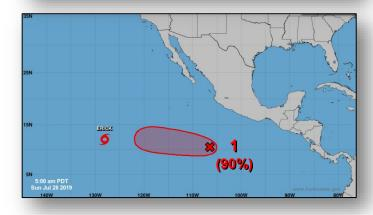
Tropical Storm Erick (Advisory #4 as of 5:00 a.m. EDT)

- 1,865 miles ESE of Hilo, Hawaii
- Moving W at 16 mph
- Maximum sustained winds 40 mph
- Forecast to become a hurricane tomorrow with continued strengthening through Tuesday
- Expected to move into the Central Pacific on Tuesday

Disturbance 1 (as of 8:00 a.m. EDT)

- Several hundred miles SSW of Manzanillo, Mexico
- Moving W at 15-20 mph
- Expected to become a tropical depression
- Formation chance next 48 hours: High (90%)
- Formation chance next 5 days: High (90%)





Warnings:

Trop Stm Hurricane Trop Stm Hurricane Trop Stm

Current wind extent:

Potential track area:

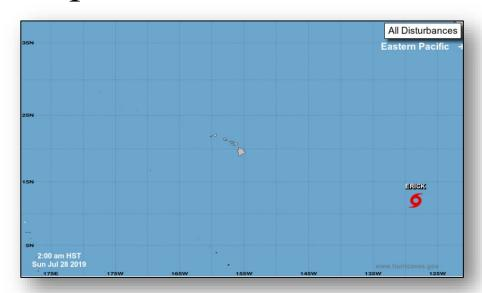
Day 1-3 Day 4-5

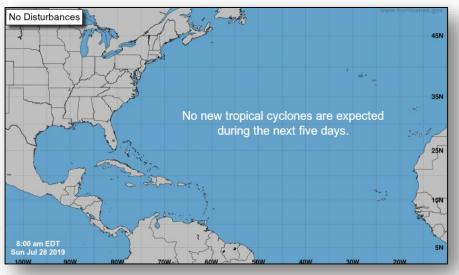
Watches:

Hurricane

Tropical Outlook – Five Day





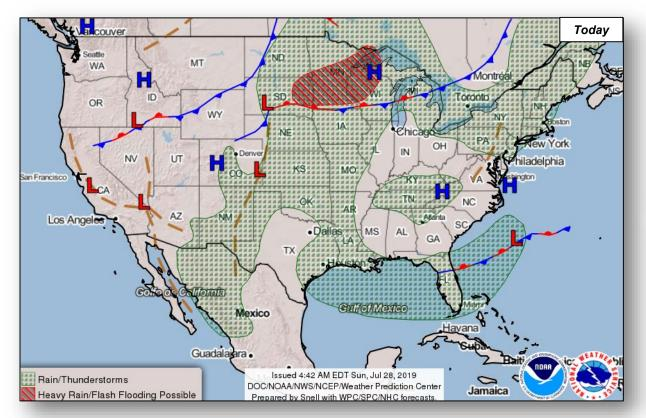


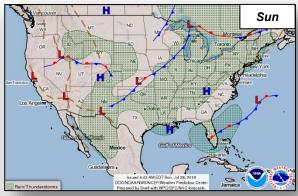
Central Pacific

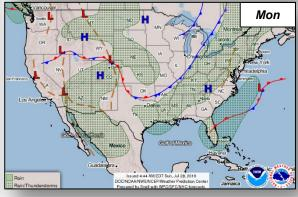
Atlantic

National Weather Forecast



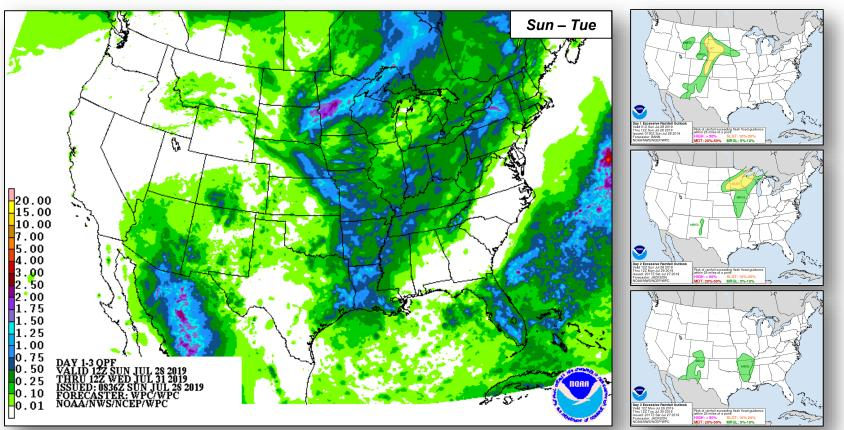






Precipitation Forecast





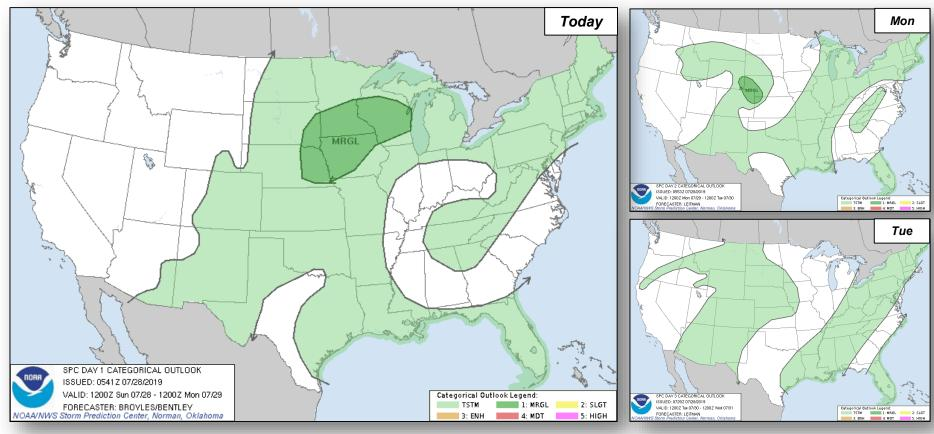
Sun

Mon

Tue

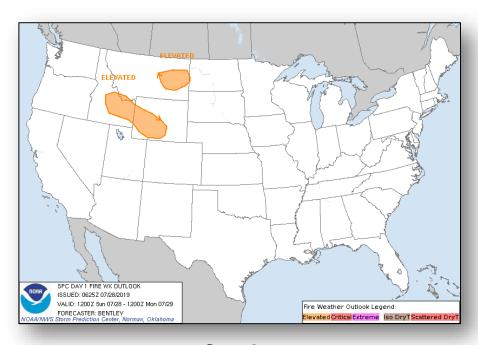
Severe Weather Outlook

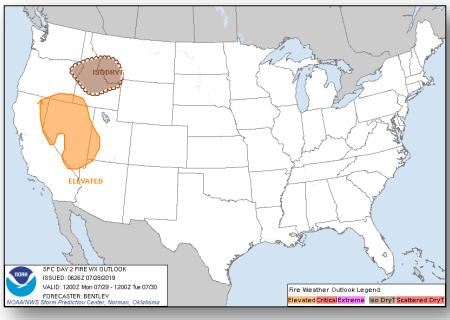




Fire Weather Outlook





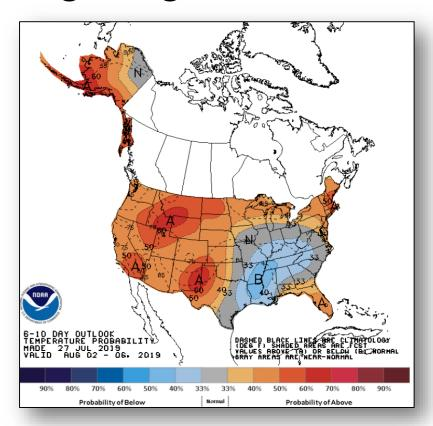


Sunday

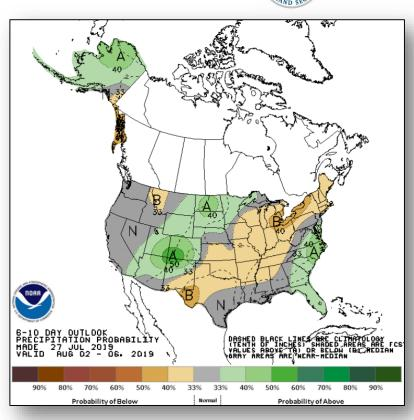
Monday

Long Range Outlooks – Aug 2-6





6-10 Day Temperature Probability




6-10 Day Precipitation Probability


Space Weather



	Space Weather Activity	Geomagnetic Storms	Solar Radiation	Radio Blackouts
Past 24 Hours	None	None	None	None
Next 24 Hours	None	None	None	None

For further information on NOAA Space Weather Scales refer to: http://www.swpc.noaa.gov/noaa-scales-explanation





Joint Preliminary Damage Assessments



Pagion	State / Location	Event	IA/PA	Number of	Start – End	
Region				Requested	Completed	Start - Enu
	NH	Severe Storm and Flooding Jul 7	IA	0	0	N/A
'			PA	1	0	7/23 – TBD
	NJ	Severe Rain Storm Jun 19-20	IA	3	3	7/16 – 7/18
"			PA	3	0	7/16 – TBD
V	IL	Severe Storms & Flooding Feb 24 – Jul 3	IA	19	0	8/12 – TBD
V			PA	29	0	7/29 – TBD

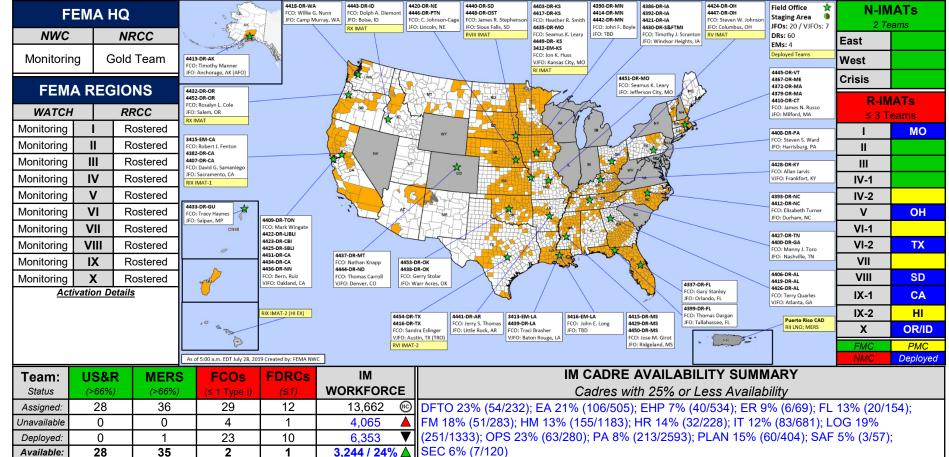
Declaration Requests in Process – 2



State / Tribe / Territory – Incident Description	Туре	IA	PA	НМ	Requested
MI – Severe Storms and Flooding	DR	Х		Х	Jun 10
WV – Severe Storms, Flooding, Landslides and Mudslides	DR		Х	Х	Jul 23

FEMA Common Operating Picture







FEMA's mission is helping people before, during, and after disasters.