The Disaster Center is dedicated to the idea that disaster mitigation is cost effective and individuals pursuing their own interest are the greatest potential force for disaster reduction.

Please consider making a small donation to the Disaster Center



When disaster mitigation is cost effective, we are on the road to bringing disasters to an end.



FEMA

Daily Operations Briefing

Friday, June 28, 2019

8:30 a.m. EDT

Significant Activity – June 27-28



Significant Events:

• Flooding – Central U.S. (Updated weekly on Wednesdays)

Tropical Activity:

- Atlantic No activity affecting U.S. interests
- Eastern Pacific:
 - Tropical Storm Alvin; No threat to U.S. interests
 - Disturbance 1: High (70%); No threat to U.S. interests
- Central Pacific No activity affecting U.S. interests
- Western Pacific Invest 95W; No threat to U.S. interests

Significant Weather:

Severe thunderstorms possible – Northern Plains

Declaration Activity:

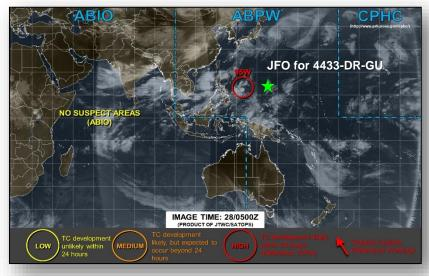
None

NWC Monitoring – Western Pacific



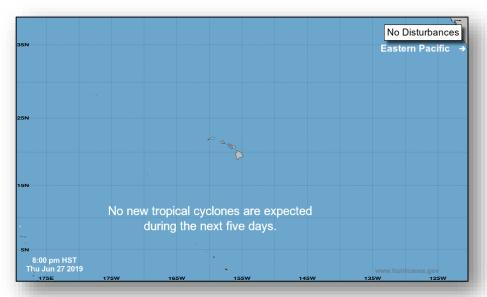
Invest 95W (As of 3:00 a.m. EDT)

- · 720 miles W of Guam; moving away from the island
- No threat to U.S. interests



Tropical Outlook – Five Day







Central Pacific

Atlantic

Eastern Pacific

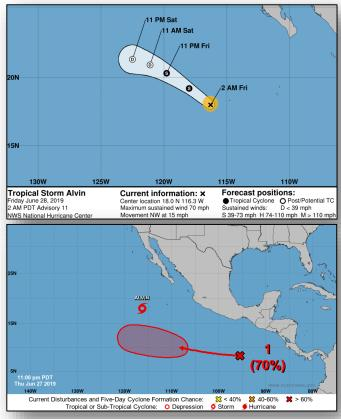
<u>Tropical Storm Alvin</u> (Advisory #11 as of 5:00 a.m. EDT)

- 535 miles SW of the southern tip of Baja California, Mexico
- Moving NW at 15 mph
- Beginning to weaken; expected to become a remnant low tomorrow
- No threat to U.S. interests

<u>Disturbance 1</u> (as of 2:00 a.m. EDT)

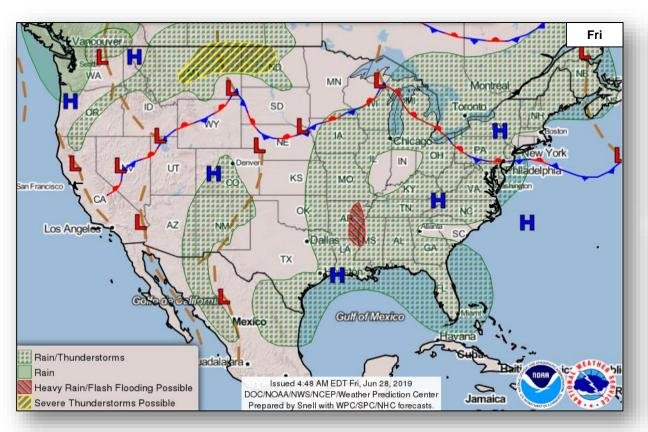
- Several hundred miles south of the Gulf of Tehuantepec
- Formation chance through 48 hours: Low (30%)
- Formation chance through 5 days: High (70%)
- No threat to U.S. interests.

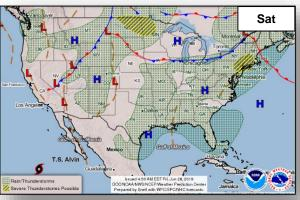




National Weather Forecast



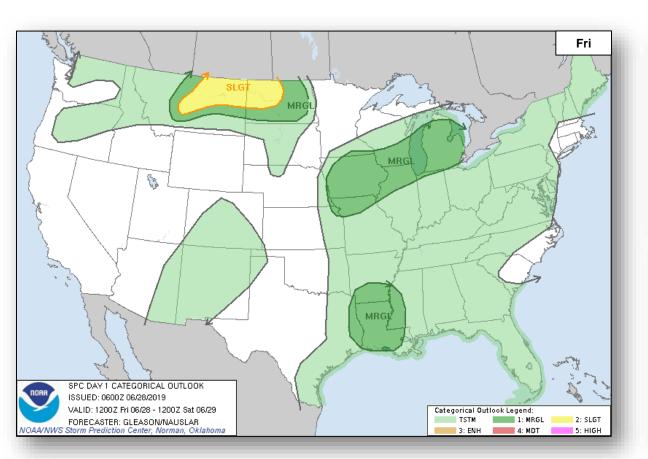


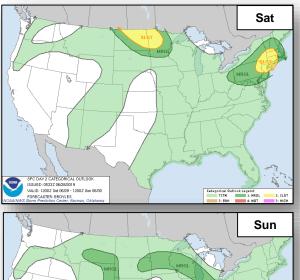




Severe Weather Outlook



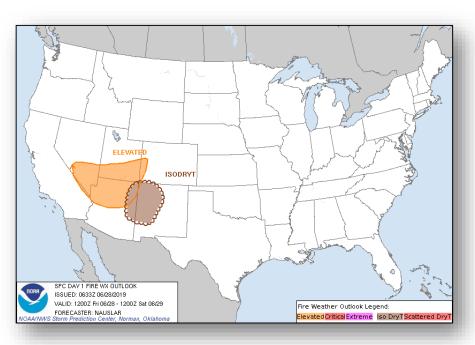


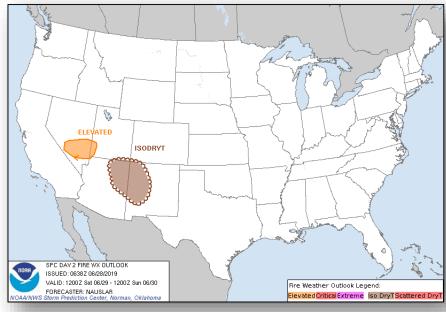




Fire Weather Outlook





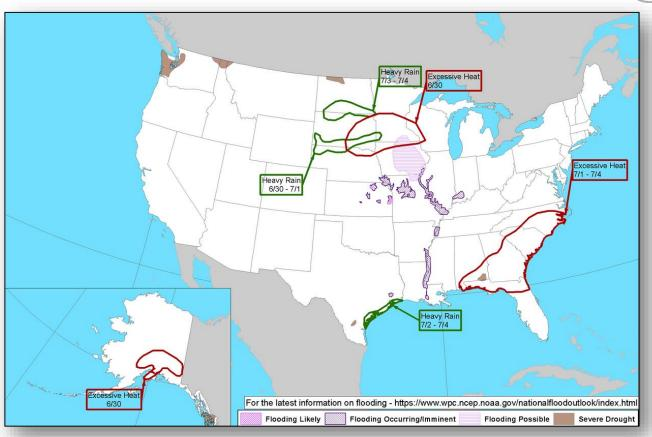


Friday

Saturday

Hazards Outlook – June 30 – July 4



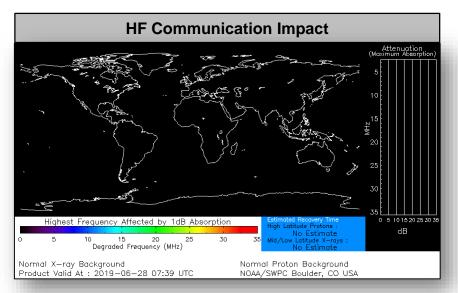


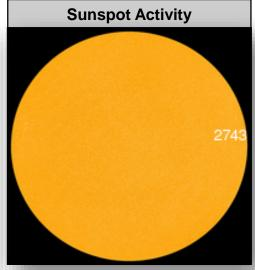
Space Weather



	Space Weather Activity	Geomagnetic Storms	Solar Radiation	Radio Blackouts
Past 24 Hours	None	None	None	None
Next 24 Hours	None	None	None	None

For further information on NOAA Space Weather Scales refer to: http://www.swpc.noaa.gov/noaa-scales-explanation





Joint Preliminary Damage Assessments



State /		Event	IA/PA	Number of Counties		Start – End
Region	Location	Event	IA/PA	Requested	Complete	Start - End
V	ОН	Severe Storms, Straight-line Winds, Tornadoes, Flooding, and Landslides May 27-29, 2019	IA	0	0	N/A
V	OH		PA	5 (-1)	3 (+3)	6/25 – TBD
VI	ОК	Flooding May 7-9, 2019	IA	0	0	N/A
	OK .		PA	52 (+1)	50 (+4)	6/12 – TBD
VII	MO	Severe Storms and Flooding		42	42	6/12 – 6/18
VII IVIO	IVIO	April 29, 2019 and continuing	PA	64	24 (+18)	6/24 – TBD
VIII	SD	Flooding May 21 – Jun 7, 2019	IA	0	0	N/A
VIII	SD		PA	24 (+16)	23 (+23)	6/24 – TBD

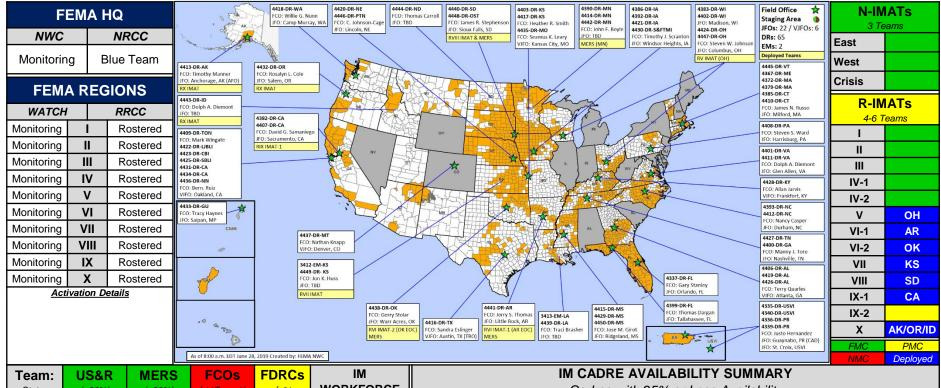
Disaster Requests & Declarations



Declaration Requests in Process					Requests APPROVED (since last report)	Requests DENIED (since last report)
3		PA	нм	Date Requested	0	0
MI – DR Severe Storms and Flooding			Х	June 10, 2019		
OR – DR Severe Storms, Flooding, Landslides, and Mudslides		Х	Х	June 10, 2019		
MO – DR Severe Storms, Tornadoes, and Flooding			Х	June 24, 2019		

FEMA Common Operating Picture





Team:	US&R	MERS	FCOs	FDRCs	IIVI
Status	(>66%)	(>66%)	(≤1Type 1)	<i>(</i> =2 <i>)</i>	WORKFORCE
Assigned:	28	36	29	12	13,540
Unavailable	0	0	1	2	3,975 ▼
Deployed:	0	5	25	8	6,458 ▲
Available:	28	31	3	2	3,107 / 23%▲

Cadres with 25% or Less Availability

EA 19% (98/513); EHP 5% (25/517); ER 10% (7/69); FL 12% (19/155); FM 24% (66/278); HM 12% (136/1,167); IT 13% (91/677); LOG 18% (233/1,313); NDRS 24% (69/282); OPS 19% (53/276); PA 6% (150/2,561); PLAN 13% (52/405); SAF 6% (3/54); SEC 9% (11/120)



FEMA's mission is helping people before, during, and after disasters.