The Disaster Center is dedicated to the idea that disaster mitigation is cost effective and individuals pursuing their own interest are the greatest potential force for disaster reduction.

Please consider making a small donation to the Disaster Center



When disaster mitigation is cost effective, we are on the road to bringing disasters to an end.



## **FEMA**

### **Daily Operations Briefing**

**Thursday, May 23, 2019** 

8:30 a.m. EDT

### Significant Activity – May 22-23



#### **Significant Events:**

- Tornado touchdown Jefferson City, MO
- Flooding Central Plains

#### **Tropical Activity:**

- Atlantic: No significant activity affecting U.S. interests
- Eastern Pacific: Disturbance 1: Medium (40%)
- Central Pacific: No significant activity affecting U.S. interests
- Western Pacific: No significant activity affecting U.S. interests

#### **Significant Weather:**

- Flooding Central U.S.
- Elevated Fire Weather NM and TX

#### **Declaration Activity:**

- Request for Major Disaster Declaration Louisiana
- Request for Major Disaster Declaration South Dakota
- Amendment No. 2 to FEMA-4429-DR-MS

## Hurricane Season begins in 8 days

### Tornado – Jefferson City, MO

#### **Current Situation:**

A large storm cell moved north from OK into southeast MO spawning multiple, potential tornadoes, impacting several small towns in/around Jefferson City, MO (Carl Junction, Oronogo, and Golden City). Significant damage reported in an isolated area.

#### Lifeline Impacts:

#### Safety & Security

 Preliminary report of structural collapses (Best Western Hotel, Apartment Building, YMCA, nursing home)

#### Health & Medical

- · Three confirmed fatalities across impacted areas
- 9 injuries
- St. Mary's Hospital is on generator power (HHS SPOTREP as of 4:38 a.m. EDT)

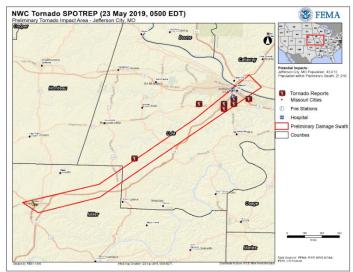
#### Energy

• 15k customer power outages (EAGLE-I as of 4:20 a.m.)

#### State/Local Response:

- · MO EOC if Fully Activated
- · MO Governor declared a State of Emergency for potential flooding March 21
- · State and Jefferson City government offices closed today
- Local US&R
  - State activated US&R MO-TF1; an advance element is on-site with a structural engineer and a Search and Reconnaissance Element
  - Local firefighters conducting rescue operations





#### FEMA Response:

- FEMA Region VII
  - RRCC activated to Level III (dayshift)
  - IMAT returning from an exercise in CO in order to be postured for response if needed
- FEMA Headquarters:
  - NWC: Steady State, Monitoring 24/7
  - NRCC ROC rostered
  - No unmet needs; no request for FEMA assistance

### Flooding – Central U.S.



#### **Current Situation:**

Two primary areas of concern: Ongoing river flooding due to excessive rainfall, and downstream impacts from USACE-managed, scheduled reservoir releases in areas that are already at-risk

#### Impacts/Potential Impacts:

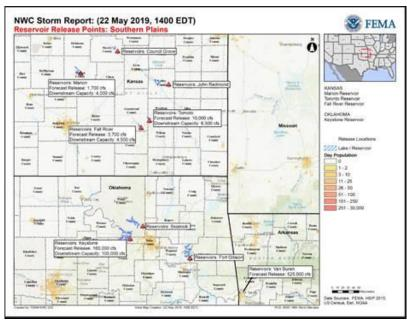
- The Keystone Dam releases (near Bixby, OK) expected to have minimal impacts on surrounding areas
  - Flooding may occur at river "pinch points" like Three Forks Harbor at Muskogee where the Arkansas, Verdigris and Grand Rivers coverage and at Van Buren, AR
  - o Flood gauges show the river running at levels just below minor flood stage

#### Safety & Security

· Mandatory and voluntary evacuations for approx. 2k residents

#### Food, Water & Sheltering

- 11 shelters are open with 95 occupants (ESF-6 report as of 6:44 a.m. EDT)
  - o OK: 6 / 82
  - o TX: 1 / 0
  - o KS: 4 / 13



### Flooding – Central U.S.



#### Response:

#### State/Local:

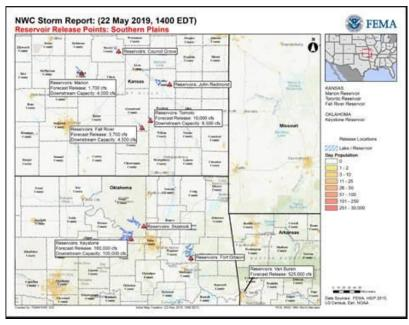
- · State EOCs in KS and MO are fully activated
- OK and IL SEOCs are partially activated

#### FEMA Regions

- FEMA Region V
  - Remains at Steady State; RWC monitoring 24/7
- FEMA Region VI
  - RRCC activated to Level III, with ESF-3 and the DCE (day shift only)
  - o IMAT-1 remains deployed to OK EOC with the DCE
  - IMAT-2 remains deployed to Austin (already in place supporting DR-4416)
  - LNO remains deployed to Oklahoma EOC
- FEMA Region VII
  - RRCC activated to Level III
  - LNO deployed to KS State EOC
  - Will preposition potable water in the Kansas City, MO area by Friday

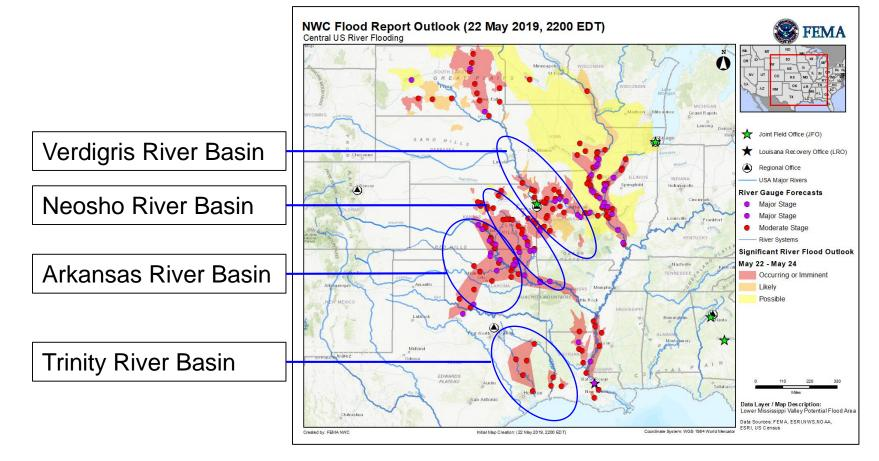
#### FEMA Headquarters

- NWC Monitoring 24/7
- NRCC ROC rostered



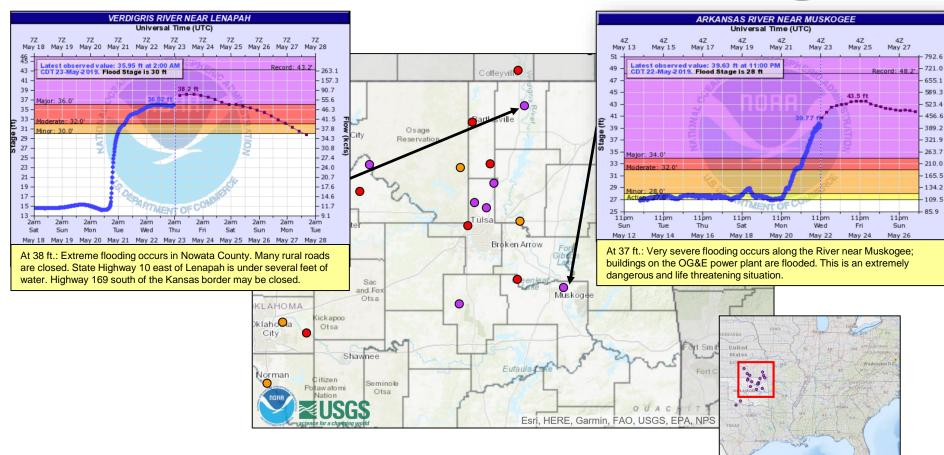
### Flooding – Central U.S.





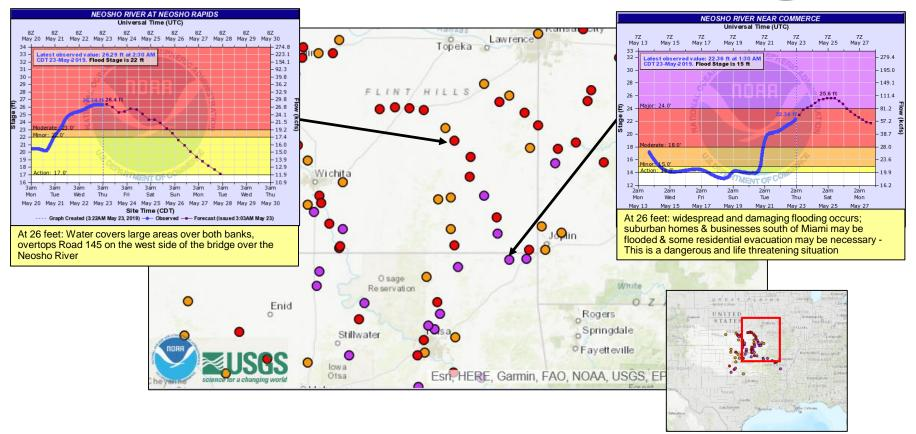
### Verdigris River Basin





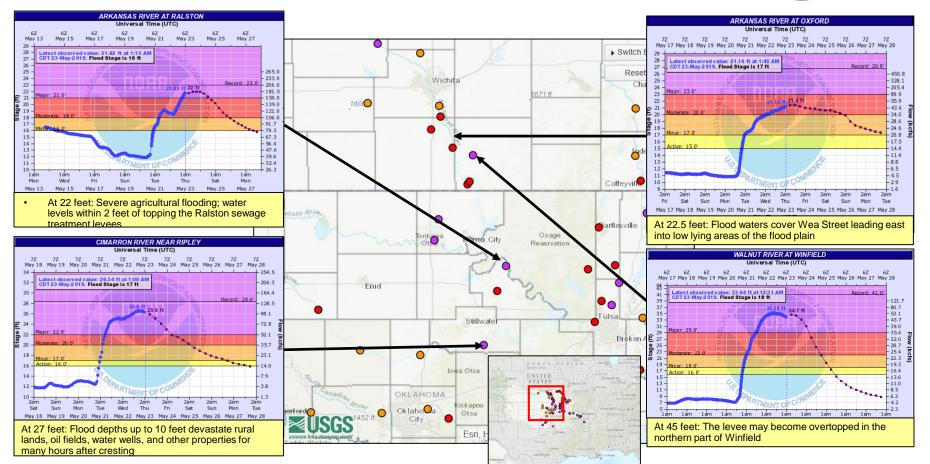
#### Neosho River Basin





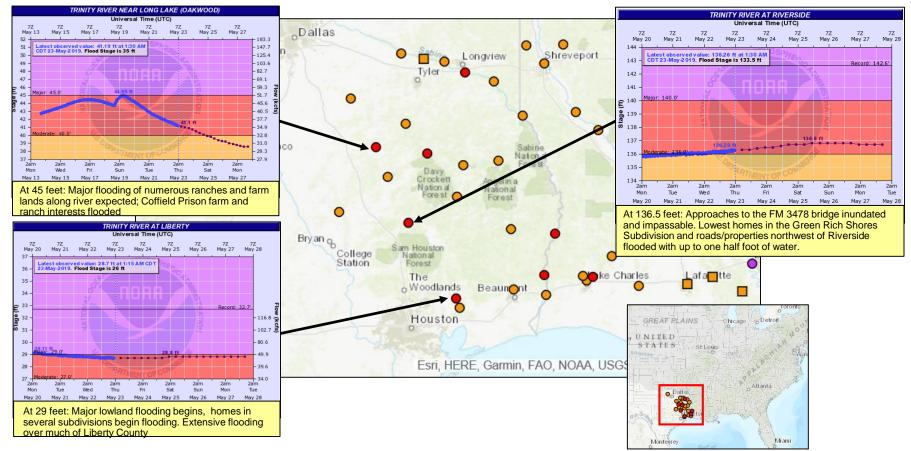
#### Arkansas River Basin





### Trinity River Basin



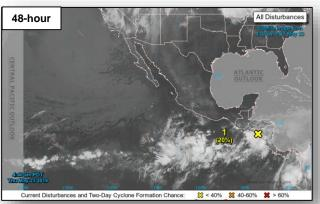


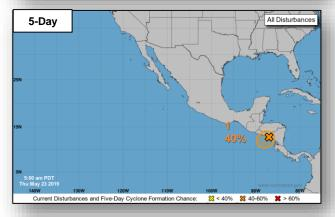
### Tropical Outlook – Eastern Pacific



#### Disturbance 1 (as of 5:00 a.m. EDT)

- Located just off the west coast of Nicaragua
- · Some gradual development possible through the weekend
- Formation chance through 48 hours: Low (20%)
- Formation chance through 5 days: Medium (40%)
- No threat to U.S. or U.S. interests









### 2019 Season Outlook

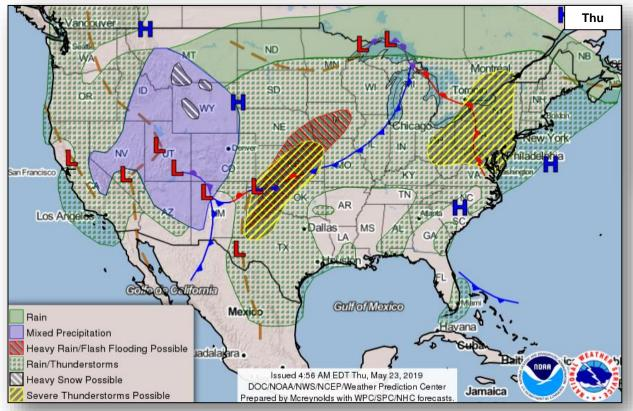
### **5-8 Tropical Cyclones**

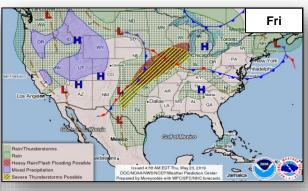
70% Above Normal Season20% Normal Season10% Below Normal Season

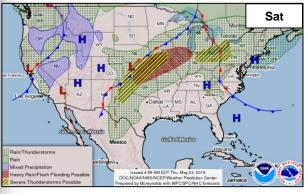
- Forecast for continued El Niño conditions
- Factors influencing tropical cyclone formation:
  - Ocean temperatures projected to remain above normal
  - Wind shear projected to remain below normal
- El Niño correlates well with above normal tropical cyclones in Central Pacific.

### National Weather Forecast



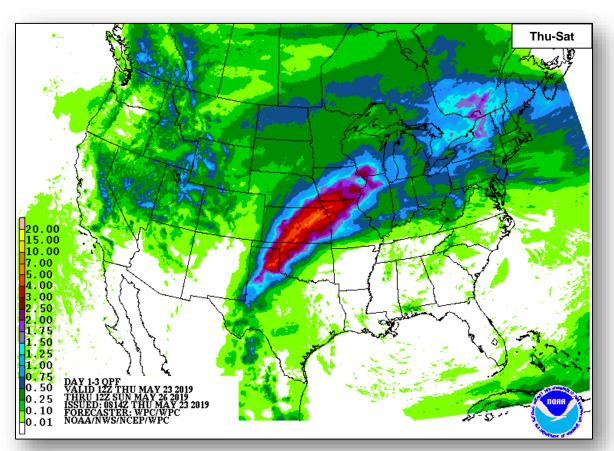


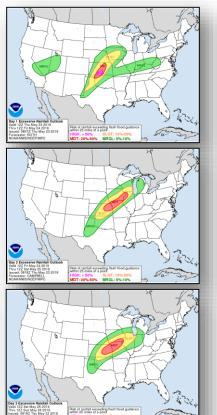




### **Precipitation Forecast**







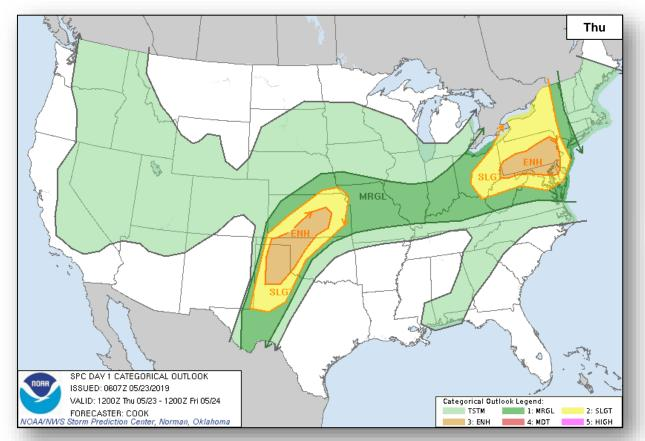
Thu

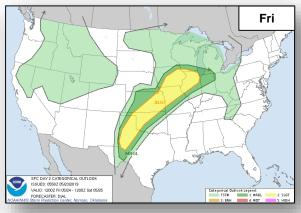
Fri

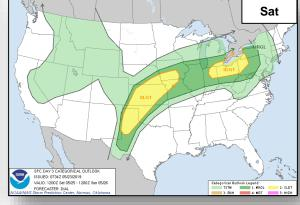
Sat

### Severe Weather Outlook



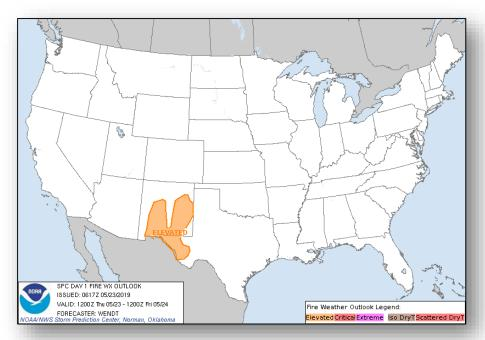


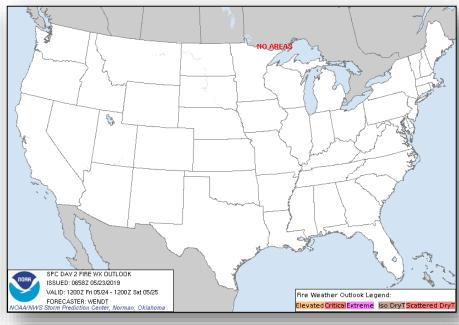




### Fire Weather Outlook





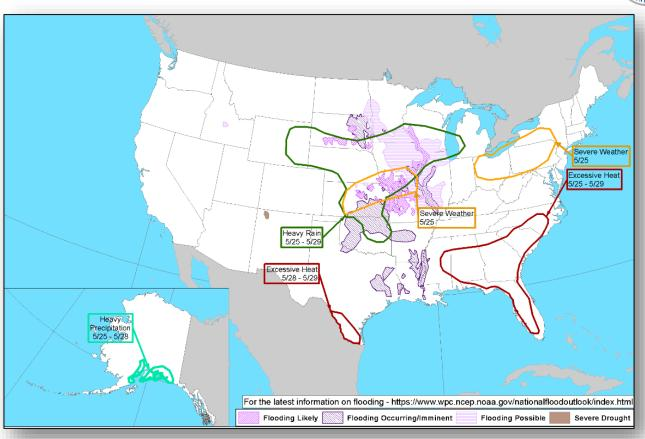


**Friday** 

Thursday

### Hazards Outlook – May 25-29







### Space Weather



	Space Weather Activity	Geomagnetic Storms	Solar Radiation	Radio Blackouts
Past 24 Hours	None	None	None	None
Next 24 Hours	None	None	None	None

For further information on NOAA Space Weather Scales refer to: http://www.swpc.noaa.gov/noaa-scales-explanation





### Joint Preliminary Damage Assessments



Region	State /	Event	IA/PA	Number of Counties		Start – End	
Region	Location	Event		Requested	Complete	Start - End	
11/	MS	Severe weather, tornadoes and flooding		0	0	N/A	
IV	IVIO	April 13-14, 2019	PA	8	0	5/21 – TBD	
VI -	OK*	Severe weather		0	0	N/A	
		April 30, 2019	PA	25	9	5/16 – TBD	
	TX	Severe weather May 7, 2019	IA	1	1	5/7 <b>– 5/22</b>	
	1.7		PA	0	0	N/A	
\/II	PTN**	Severe storms and flooding March 13, – April 1, 2019	IA	1	1	4/18 – 5/22	
VII			PA	1	1	4/17 – 5/9	

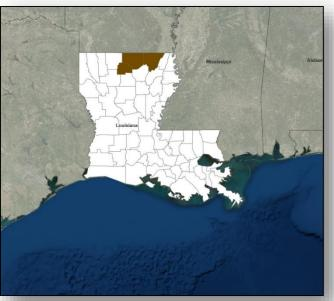
\*PDAs temporarily suspended \*\*Ponca Tribe of Nebraska

### **Declaration Request**

#### Louisiana

- The Governor requested a Major Disaster Declaration on May 21, 2019
- For severe storms and tornadoes during the period of April 24-25, 2019
- Requesting:
  - Individual and Public Assistance for Lincoln, Morehouse, and Union Parishes
  - Hazard Mitigation statewide





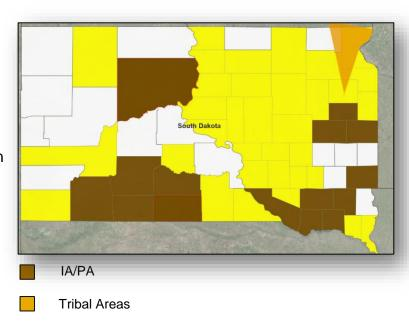
IA/PA

### **Declaration Request**



#### South Dakota

- The Governor requested a Major Disaster Declaration on May 21, 2019
- For snowstorm, severe winter storm and flooding during the period of March 13 to April 26, 2019
- Requesting:
  - o Individual Assistance (only) for the Pine Ridge Indian Reservation
  - Public Assistance (only) for 42 counties and the Lake Traverse Indian Reservation
  - Individual and Public Assistance for 16 counties as well as the Cheyenne River, and the Rosebud Indian reservations
  - o Hazard Mitigation for all areas within the state



### Disaster Requests & Declarations



Declaration Requests in Process					Requests APPROVED (since last report)	Requests DENIED (since last report)
3	IA	PA	НМ	Date Requested	0	0
MT – DR Snowstorms and Flooding		Х	Х	May 9, 2019		
LA – DR Severe Storms and Tornadoes		Χ	Х	May 21, 2019		
SD – DR Snowstorm, Severe Winter Storm, and Flooding		X	Х	May 21, 2019		

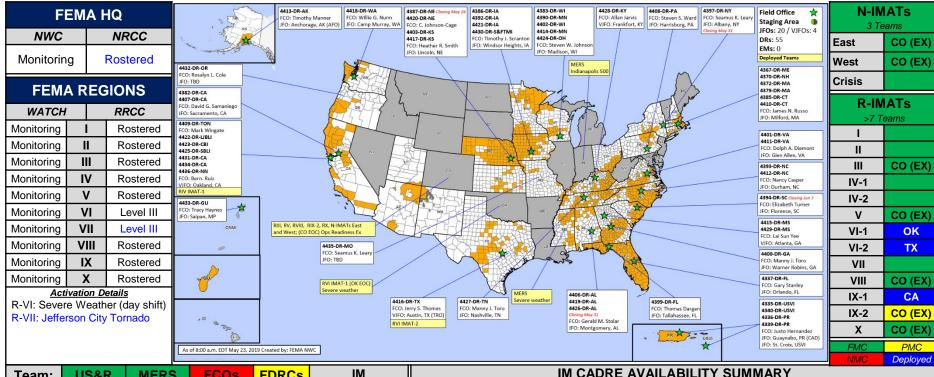
### Disaster Amendments



	Amendment	Date Issued	Action
Amend	dment No. 2 to FEMA-4429-DR-MS	May 22, 2019	Adds 4 counties for Public Assistance

### FEMA Common Operating Picture





Team:	US&R	MERS	FCOs	FDRCs	IM
Status	(>66%)	(>66%)	(≤1 <i>Type 1</i> )	(=2)	WORKFORCE
Assigned:	28	36	29	12	13,154 ▼
Unavailable	1 (+1)	0	0	0	3,641
Deployed:	0	1	25	10	5,707 ▲
Available:	27 (-1)	35	4	2	3,806/ 28%

#### IM CADRE AVAILABILITY SUMMARY

Cadres with 25% or Less Availability

EA 25% (126/509); EHP 7% (34/487); ER 3% (2/60); FL 17% (28/166); HM 19% (205/1,106); IT 24% (158/652); LOG 19% (253/1,313); NDRS 25% (69/273); OPS 22% (56/259); PA-NEW 6% (150/2,424); PLAN 18% (66/376); SAF 8% (4/53); SEC 15% (19/123)



# FEMA's mission is helping people before, during, and after disasters.