The Disaster Center is dedicated to the idea that disaster mitigation is cost effective and individuals pursuing their own interest are the greatest potential force for disaster reduction.

Please consider making a small donation to the Disaster Center



When disaster mitigation is cost effective, we are on the road to bringing disasters to an end.



FEMA

Daily Operations Briefing Friday, March 22, 2019 8:30 a.m. EDT

Significant Activity – Mar 21-22



Significant Events: Flooding – Central U.S.

Tropical Activity: No activity affecting U.S. interests

Significant Weather:

- Freezing rain possible Northeast
- Heavy snow possible Central Rockies and Northeast

Declaration Activity:

- Major Disaster Declaration approved Nebraska
- Major Disaster Declaration request Iowa

Flooding – Central U.S.



Current Situation

Flooding concerns continue for the Missouri River basin. FEMA Region VII RRCC is maintaining situational awareness of the Missouri and Mississippi Rivers.

Lifeline Impacts

Safety and Security:

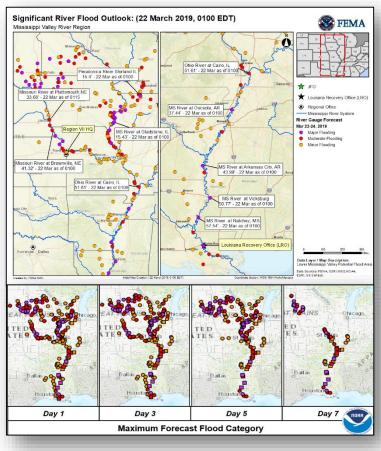
- MO: Rushville-Sugar Lake levee (Buchanan County) overtopped and breached impacting communities of Winthrop and Lewis and Clark Village, which were evacuated prior to breach
- KS: Private levees Henry Pohl (Atchison County) and Unit 500-R (Doniphan County) have overtopped, primarily impacting agricultural land

Food, Water, and Sheltering:

- Evacuations ongoing throughout impacted flood areas
- Portions of St. Joseph, MO, Elwood, KS, and Wathena, KS along the Missouri River are under voluntary evacuations *(combined pop. 79k)*
- Shelters:
 - o KS: shelters have closed
 - NE: 8 open with 317 (+49) occupants
 - o IA: 4 open with 42 (-2) occupants
 - o MO: 1 open with 12 occupants (Region VII SLB, as of 9:27 p.m. EDT)
- NE: power restored to wells in Lincoln, voluntary water restrictions in effect

Transportation:

- Multiple road and bridge closed throughout impacted areas; detours in place
- US-50 closed at KS/MO state line, alternate routes available
- NE: 81 highways affected, 15 bridges significantly damaged



Flooding – Central U.S.

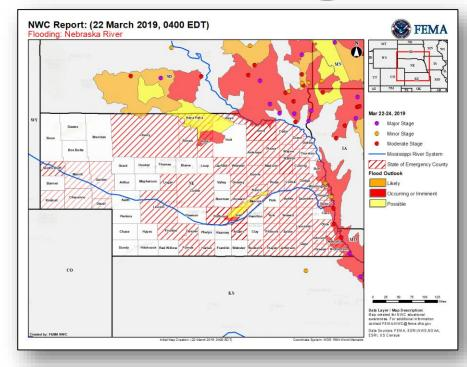
FEMA

State / Local Response

- NE and IA EOCs at Full Activation
- SD, KS, MS, TN, IL EOCs at Partial Activation
- States of Emergency (or equivalent) declared:
 - o OH, WI, KS, NE, IA and MO
 - Tribal Nations in NE: Omaha Tribe, Ponca Tribe, Winnebago Tribe, Santee Sioux, and the Sac and Fox of the Missouri
 - $\circ~$ Tribal Nation in IA: Sac and Fox of the Mississippi
- NE National Guard assisting with traffic control and security
- Major Disaster Declaration requested for IA

FEMA / Federal Response

- FEMA Region VII
 - o RRCC at Level III (day shift only)
 - IMAT deployed to NE (assisting Winnebago Tribe of Nebraska)
 - LNOs deployed to IA EOC; LNO demobilized from NE
 - Volunteer Agency Liaison (VAL) deployed to NE EOC
- FEMA Region VIII
 - $\circ~$ Denver MOC at Steady State, continues to monitor
 - LNO deployed to SD EOC
- Major Disaster Declaration approved for NE
- FEMA NWC at Steady State; continues to monitor

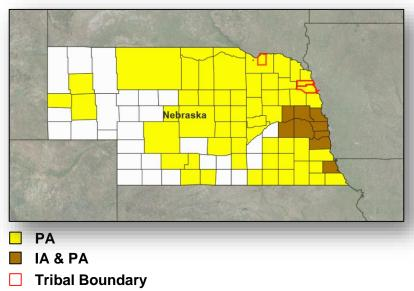


Declaration Approved

FEMA-4420-DR-NE

- Major Disaster Declaration was approved on March 21, 2019 for the State of Nebraska
- For a severe winter storm, straight-line winds, and flooding, which occurred March 9, 2019 and continuing
- Provides:
 - o Individual Assistance for 9 counties
 - Public Assistance (Categories A and B) for 65 counties and for the Santee Sioux Nation, Ponca Tribe of Nebraska, Omaha Tribe of Nebraska, Sac and Fox Nation, and Winnebago Tribe
 - $\circ~$ Hazard Mitigation statewide
- FCO is Constance Johnson-Cage





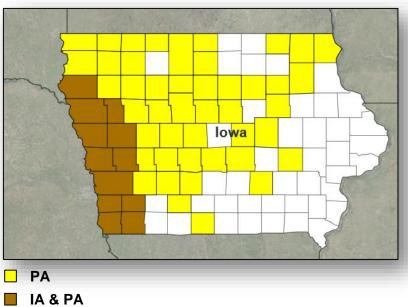
Α	В	С	D	E	F	G	Н
Debris Removal	Emergency Protective Measures	Road Systems & Bridges	Water Control Facilities	Public Buildings & Contents	Public Utilities	Parks, Recreational Areas & Other Facilities	Fire Management

Declaration Request

<u>lowa</u>

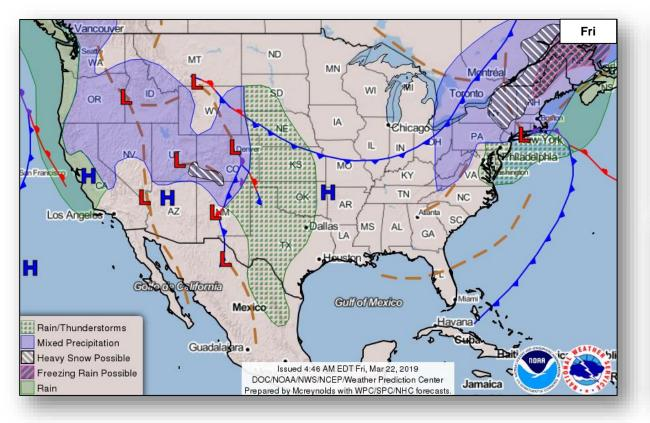
- On March 21, 2019, the Governor requested an expedited Major Disaster Declaration
- For severe storms and flooding beginning on March 12, 2019 and continuing
- Requesting:
 - $\circ~$ Individual for 12 counties
 - $\circ~$ Public Assistance for 57 counties
 - Hazard Mitigation statewide

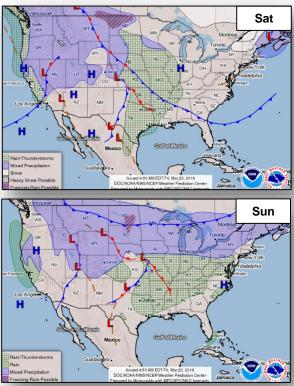




National Weather Forecast

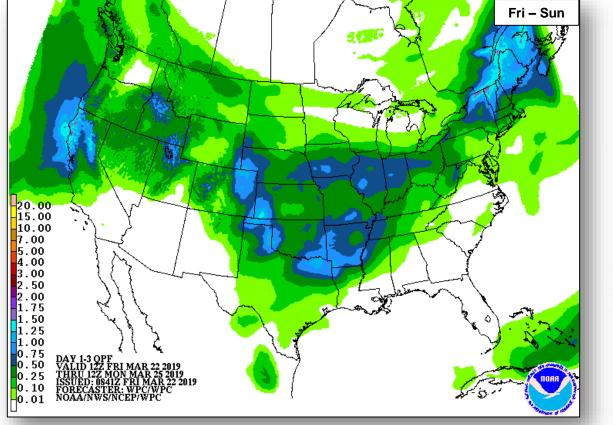


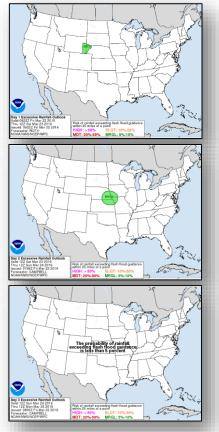




Precipitation Forecast







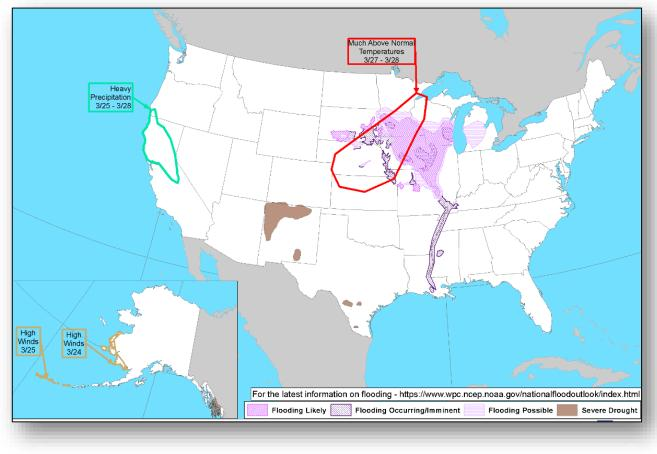
Fri

Sat

Sun

Hazards Outlook – Mar 24-28

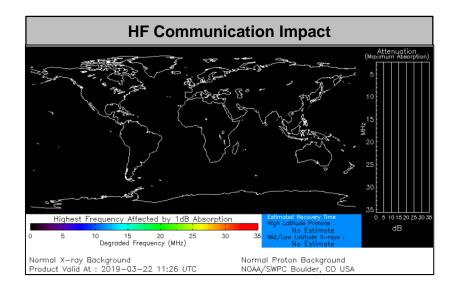


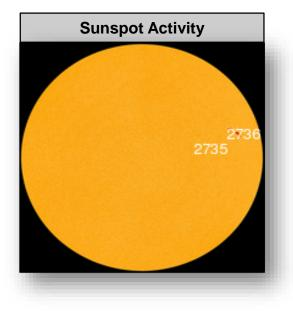


Space Weather



	Space Weather Activity	Geomagnetic Storms	Solar Radiation	Radio Blackouts				
Past 24 Hours	None	None	None	None				
Next 24 Hours	None	None	None	None				
For further information on NOAA Space Weather Scales refer to: <u>http://www.swpc.noaa.gov/noaa-scales-explanation</u>								





Joint Preliminary Damage Assessments



Pagion	State /	Event	IA/PA	Number of Counties		Start – End
Region	Location	Event		Requested	Complete	Start – End
	AL	Severe Weather and Flooding	IA	3	3	3/11 – 3/20
	AL	February 6-22, 2019		11	2 (+2)	3/11 – TBD
IV	КY	Severe Weather and Flooding	IA	0	0	N/A
IV	ΓΪ	February 6, 2019		58	39 (+10)	3/11 – TBD
	TN	Severe Weather and Flooding February 6, 2019		8	8	3/12 – 3/20
				61	60 (+26)	3/12 – TBD
		Flooding and Severe Storms February 5-13, 2019		0	0	N/A
V	ОН			20	20 (+3)	3/11 – 3/21
	Neuroia Nation	Winter Storms	IA	0	0	N/A
	Navajo Nation	February 20-23, 2019		1	0	3/20 – TBD
IX	FSM	Typhoon Wutip	IA	0	0	N/A
	(Chuuk and Yap)	February 19-22, 2019		2	0	3/20 – TBD

Disaster Requests & Declarations



Declaration Requests in Pro	Requests APPROVED (since last report)	Requests DENIED (since last report)				
4	IA	РА	нм	Date Requested	1	0
La Jolla Band of Luiseño Indians – DR Severe Storms, Flooding, Landslides, and Mudslides			х	March 8, 2019		
VT – DR (Appeal) Severe Winter Storm		х	х	March 14, 2019		
Cahuilla Band of Indians – DR Severe Storms and Floods		х	х	March 15, 2019		
NE – DR Severe Winter Storm, Straight-line Winds, and Flooding	x	х	x	March 19, 2019	Declared March 21, 2019	
IA – Severe Storm and Flooding	×	x	x	March 21, 2019		

Readiness – Deployable Teams and Assets



National and Regional Resources			Cadres with 25% or Less Availability							
IM Workforce	Other:	 ▲ 12,991 ▼ 3,924 / 30% 3,550 	EHP 8% (34/456); E (264/1,339); NDRS 2							
N-IMAT	Deployed: East: West: Crisis:	▲ 5,517 Available Available Available		FCO: Timothy Manner FC	118-DR-WA 4402-DR-WI C0: Dolph A. Diemont 4390-DR-MN O: Camp Murray, WA 4381-DR-MI 4414-DR-MN FC0: Steven V			4397-DR-NY FCO: Seamus K. Leary JFO: Albany, NY	Field Office Staging Area JFOs: 16 / VJFOs: 6 DRs: 51	
Regional IMAT (4-6 Teams)	Assigned: Available: PMC / NMC: Deployed:	13 6	4382-DR-CA 4407-DR-CA FCO: David G. Samaniego JFO: Sacramento, CA	OR	JFO: Madison				EMs: 0 Deployed Teams 4354-DR-ME 4355-DR-NH 4356-DR-VT 4367-DR-ME 4370-DR-NH	
N-ISB Teams (3 Teams)	Team A: Team B: Team C:	Available Available Available	RIX IMAT-1 409-DR-TOH FCO: Mark Wingate VIFO: Oakland, CA		WV SO				4371-DR-NH - 4372-DR-MA 4379-DR-MA 4380-DR-VT 4385-DR-CT	
US&R (>66%)	Assigned: Available: PMC / NMC: Deployed:	28 26 : 2 0	4396-DR-CNMI 4398-DR-GU 4404-DR-CNMI FCO: B. Bern Ruiz JFO: Saipan, MP			CK CK			4410-DR-CT FCO: James N. Russo JFO: Milford, MA 4401-DR-VA 4411-DR-VA FCO: Donald Keldsen JFO: Glen Allen, VA	
MERS (>66%)	Assigned: Available: PMC / NMC: Deployed:	36 36 (+1) 0 0 (-1)	Centra RVII II Centra RVII II Centra RVII II Centra	I U.S. Flooding No (SDE COC) I U.S. Flooding Io (IA EOC) I U.S. Flooding IAT (Lincoln, NE)		A Company			4393-DR-NC 4393-DR-NC FCO: Albert Lewis JFO: Durham, NC 4394-DR-SC FCO: Elizabeth Turner JFO: Florence, SC	
FCO (=3 Type I)	Assigned: Available: PMC / NMC: Deployed:	29 6 : 0 23		4392-DR-IA 4366-DR-IA FCO: Timothy Scr.	anton 4416-DR-TX FCO: Jerry S. Thomas V/FO: Austin, TX (TRO)	FCO: Gerard M. Stolar FCO	06-DR-AL O: Gerry M. Stolar P: Dothan, AL	4400-DR-GA FCO: Manny J. Toro JFO: Warner Robins, GA	4415-DR-MS FCO: Jon K. Huss VJFO: Atlanta, GA 4335-DR-USVI 4340-DR-USVI	
FDRC (≥3)	Assigned: Available: PMC / NMC: Deployed:	12 3	As of 3:00 a.m. EDT March 22, 2019 Created by	4403-DR-KS 4417-DR-KS 4420-DR-NE 4387-DR-NE 4387-DR-NE <i>Closit</i> FCO: C. Johnson-	RVI IMAT-2	AL Tornado Support RIV IMAT-1 (EOC) RIV LNOS (EOC) MERS (Auburn)	PCO-Informa J Ander IPC: Orlando, FL		4336-DR-PR 4339-DR-PR FCO: Michael F. Byrne JFO: St. Croix, USVI JFO: Guaynabo, PR (CAD)	

FEMA Readiness – Activation Teams



Status		Activated Team	Activation Level	Activation Times	Reason / Comments
NWC (5 Teams)	Steady State				
NRCC (2 Teams)	Available				Primary – Gold Team
HLT	Available				
RWC / MOCs (10 Regions)	Available				
RRCCs (10 Regions)	Available	Region VII	Level III	Day shift	Flooding

Backup Regions: VI, I, and V



FEMA's mission is helping people before, during, and after disasters.

Click <u>here</u> to subscribe to this briefing.