The Disaster Center is dedicated to the idea that disaster mitigation is cost effective and individuals pursuing their own interest are the greatest potential force for disaster reduction.

Please consider making a small donation to the Disaster Center



When disaster mitigation is cost effective, we are on the road to bringing disasters to an end.



# **FEMA**

# **Daily Operations Briefing**

Tuesday, March 19, 2019

8:30 a.m. EDT

# Significant Activity – Mar 18-19



Significant Events: Flooding – Central U.S.

**Tropical Activity:** No activity affecting U.S. interests

### **Significant Weather:**

Rain/thunderstorms – CA; southern TX; FL

### **Declaration Activity:**

- Request for Cahuilla Band of Indians
- Amendment #8 for FEMA-4399-DR-FL

# Flooding – Central U.S.



#### **Current Situation**

Major to historic river flooding continues across parts of the Missouri and Mississippi River basins where heavy rainfall last week caused rapid snow melt. Ice jams and levee overtopping remain a concern. NE rivers have crested or are expected to crest in 24-48 hours. The Missouri River system is expected to reach peak flow by Tuesday. Rivers/tributaries continue to improve across the region although major to moderate flooding will continue into next week. Flooding concerns remain as water recedes but warmer weather may add snowmelt.

### **Lifeline Impacts**

### Safety and Security

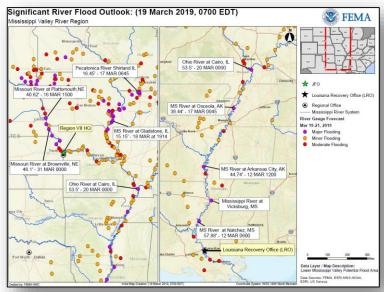
- NE: All levees south of Decatur have failed or overtopped; water is receding around Arlington (Washington County); USACE reducing Gavin's Point Dam discharge rate to lessen impacts downstream
  - Majority of these impacts are limited to agricultural areas and road closures
- MO: Multiple levees in Atchison and Holt counties have been breached or overtopped
- IA: Significant damage expected to the Joe Reisner Dam in Humboldt County due to ice jams; 3 levees on Missouri River have breached

#### Food, Water, and Sheltering

- · Mandatory and voluntary evacuations ongoing
- Shelters: NE 8 with 475 occupants; IA 4 with 31 occupants (ARC Midnight Shelter Count as of 6:57 a.m.)
- NE: 42 wastewater treatment facilities remain non-operational

#### Health and Medical

- Confirmed fatalities: 2 in NE, 1 in IA
- NE: Pender Community Hospital (Thurston County) is inoperable and evacuated
- IA: Nursing home in Blackhawk County may evacuate due to rising waters



# Flooding – Central U.S.

### **Energy**

- NE: Cooper Nuclear Power Station remains operational; water levels receding
- Minimal power outages throughout impacted area

### Transportation

- NE: 51 state highways closed; Routes to Fremont are now open.
- IA: Most road closures centered around Council Bluffs, Nebraska City, and Davenport; I-29 along the MO river closed in multiple locations
- MO: I-29 closed at Rockport (Atchison County); minor roads and state highways are beginning to close

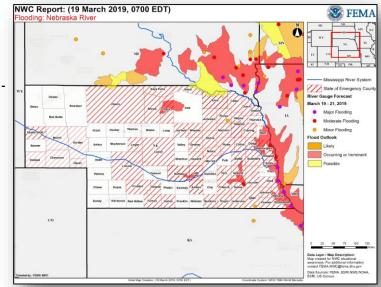
### Hazardous Materials

- NE: 36 wastewater treatment plants discharging raw sewage into the Platte & Missouri Rivers to maintain operations
- NE: Multiple propane tanks loose and floating in the rivers;
- NE: Offutt AFB reporting a 46,000 gallon diesel tank leaking; amount of release and impact unknown
  - Minimal health impacts are expected

### State / Local Response

- Activated State EOCs:
  - Full Activation: NE, IA
  - o Partial Activation: KS (Day shift only), MO (Day shift, then Monitoring for night shift)
- States of emergency (or equivalent) declared:
  - KS, NE, IA, Omaha Tribe, Ponca Tribe, Winnebago Tribe, and Santee Sioux all of Nebraska, and Sac and Fox of the Mississippi of Iowa
- US&R NE-TF1 has returned to Lincoln awaiting orders
- NE National Guard supporting water rescues, evacuations, and infrastructure support



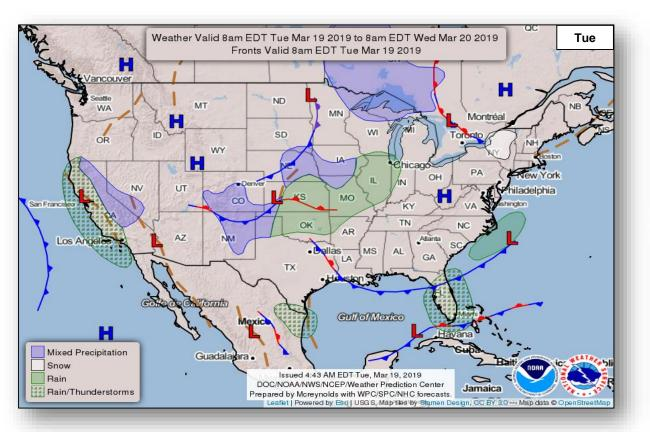


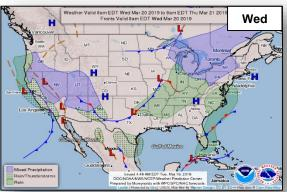
### **FEMA Response**

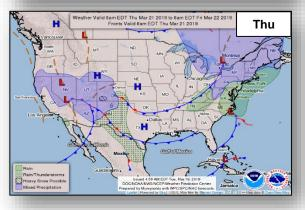
- FEMA Region VII RWC at Enhanced Watch (24/7)
- FEMA Region VII IMAT deployed to NE
- LNOs deployed to IA & NE EOCs
- FEMA NWC at Steady State; continues to monitor

### National Weather Forecast



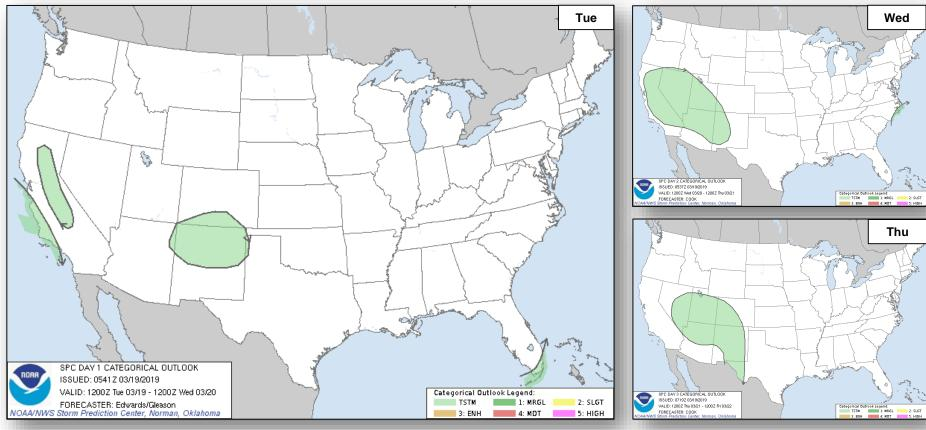






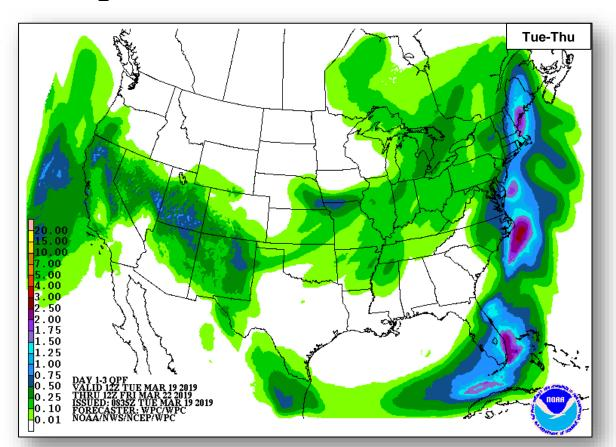
### Severe Weather Outlook

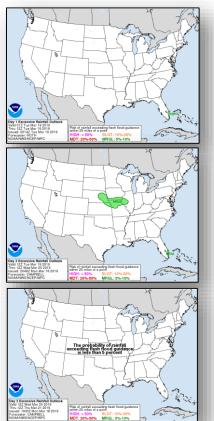




# **Precipitation Forecast**







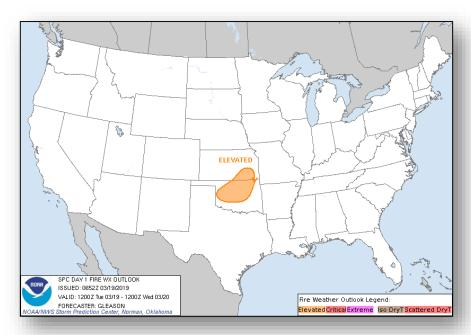
Tue

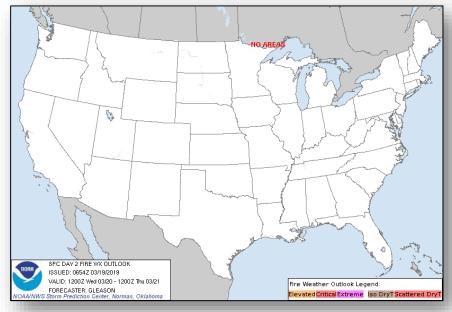
Wed

Thu

### Fire Weather Outlook





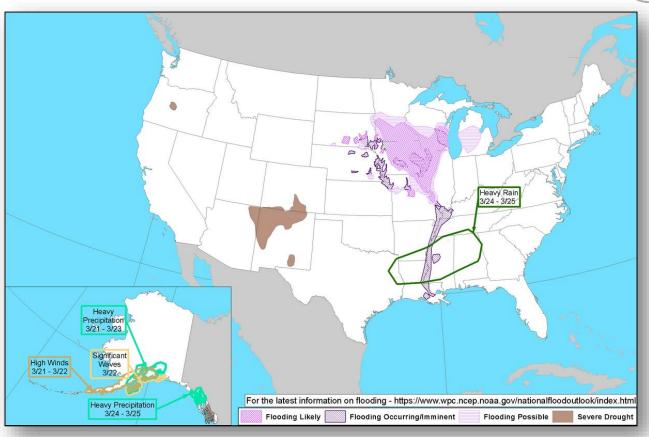


Wednesday

Thursday

# Hazards Outlook – Mar 21-25






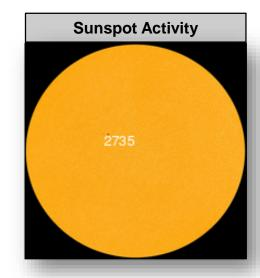
# Space Weather



	Space Weather Activity	Geomagnetic Storms	Solar Radiation	Radio Blackouts
Past 24 Hours	None	None	None	None
Next 24 Hours	None	None	None	None

For further information on NOAA Space Weather Scales refer to: http://www.swpc.noaa.gov/noaa-scales-explanation





# Joint Preliminary Damage Assessments



	State /			Number o	f Counties	
Region		Event	IA/PA	Requested	Completed	Start – End
	AL	Severe Weather and Flooding	IA	3	2	3/11 – TBD
	AL	February 6-22, 2019	PA	0	0	N/A
IV	KY	Severe Weather and Flooding	IA	0	0	N/A
IV	K I	February 6, 2019	PA	52	20	3/11 – TBD
	TNI	Severe Weather and Flooding February 6, 2019		9	5	3/12 – TBD
	TN			61	28	3/12 – TBD
V	ОН	Flooding and Severe Storms February 5-13, 2019	IA	0	0	N/A
V	ОП		PA	20	17	3/11 – TBD
	CA	Winter Storms January 31, 2019 and continuing	IA	2	2	3/5 – <mark>3/18</mark>
			PA	22	22	3/5 - 3/18
	lipay Nation of Santa Ysabel Navajo Nation	Winter Storms	IA	0	0	N/A
IX		February 13-15, 2019	PA	1	1	$3/14 - \frac{3}{18}$
'^		Winter Storms	IA	0	0	N/A
	Navajo Nation	February 20-23, 2019	PA	1	0	3/20 – TBD
	FSM (Chuuk and Yap)	Typhoon Wutip	IA	0	0	N/A
	Town (Orlunk and Tap)	February 19-22, 2019	PA	2	0	3/22 – TBD

# **Declaration Request**



### Cahuilla Band of Indians

- On March 18, 2019, the Chairman requested a Major Disaster Declaration for the Cahuilla Band of Indians
- For severe storms and flooding during the period of February 14 to March 16, 2019
- Requesting:
  - Public Assistance including direct federal assistance
  - Hazard Mitigation



PA

# Disaster Requests & Declarations



Declaration Requests in Pro	Requests APPROVED (since last report)	Requests DENIED (since last report)				
3	IA	PA	нм	Date Requested	0	0
La Jolla Band of Luiseño Indians – DR Severe Storms, Flooding, Landslides, and Mudslides		Х	Х	March 8, 2019		
VT – DR (Appeal) Severe Winter Storm		Х	Х	March 14, 2019		
Cahuilla Band of Indians – DR Severe Storms and Floods		Х	X	March 18, 2019		

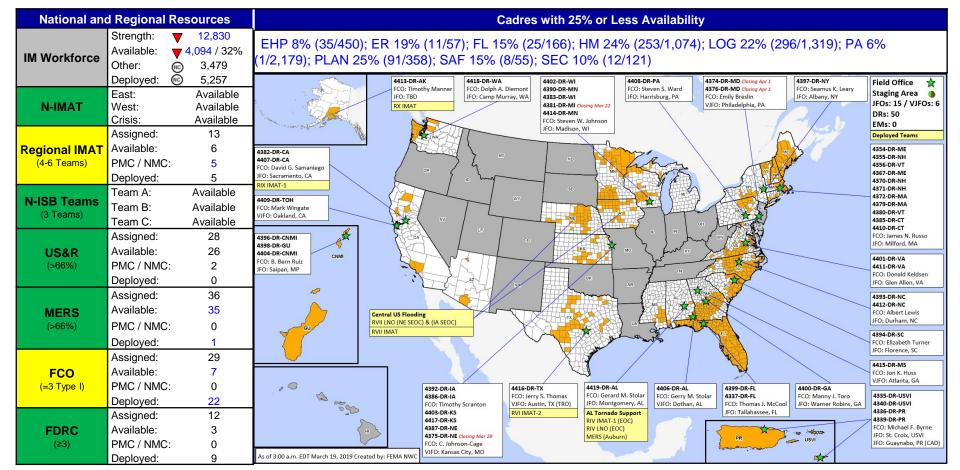
# Disaster Amendments



Amendment	Date Issued	Action
Amendment No. 8 to FEMA-4399-DR-FL	March 18, 2019	Amends cost-sharing arrangements

# Readiness – Deployable Teams and Assets





# FEMA Readiness – Activation Teams



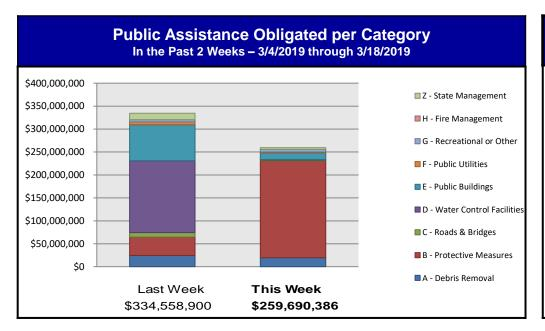
Sta	Status		Activation Level	Activation Times	Reason / Comments
NWC (5 Teams)	Steady State				
NRCC (2 Teams)	Available				Primary – Gold Team
HLT	Available				
RWC / MOCs (10 Regions)	Activated	Region VII	Enhanced Watch	(24/7)	Flooding
RRCCs (10 Regions)	Available				

Backup Regions: VI, I, and V

# Public Assistance Grant Program



	PA Project Worksheets Obligated									
		in past week, as of 03/18/19 at 1500 EDT								
	Emergency Work Permanent Work									
PA Category	A - Debris Removal	B - Protective Measures	C - Roads & Bridges	D - Water Control Facilities	E - Public Buildings	F - Public Utilities	G - Recreational or Other	H - Fire Management	Z - State Management	Total
Number Of PWs Obligated	119	133	67	13	248	41	73	0	69	763
Federal Share Obligated	\$19,786,603	\$210,704,794	\$2,379,279	\$505,820	\$14,641,667	\$1,981,425	\$5,754,277	\$0	\$3,936,520.32	\$259,690,385.78



### This weeks PA Highlights

- In 4339-PR
  - \$184 Million obligated for Category B –
     Protective Measures
- In 4332-TX
  - \$14 Million obligated for Category B Protective Measures
  - \$4 Million obligated for Category E Public Buildings

# Direct Housing



000	*Not including 43	37-FL for the	week of 3/11/20	19 and 3/18/201	9
,000					
,500 -					
,000					
,500 -					
,000 -					
,500 -					
,000 -					
,500 -					
.000 -					

		AND SECO	
DR	IA Declaration Date	Program End Date	Current # of Households in Direct Housing (Weekly Change)
4407-CA	11/12/2018	5/12/2020	229 (-4)
4399-FL	10/11/2018	4/11/2020	721 (+37)
4393-NC	9/14/2018	3/14/2020	592 (+23)
4366-HI	5/11/2018	11/11/2019	6 (0)
4344-CA	10/10/2017	4/10/2019	116 (-4)
4340-USVI	9/20/2017	9/7/2019	8 (0)
4339-PR	9/20/2017	9/20/2019	115 (-14)
4337-FL	9/10/2017	3/10/2019	No extensions have been made
4332-TX	8/25/2017	8/25/2019	594 (-15)
4277-LA	8/14/2016	4/30/2019	291 (-6)



States with Currently Occupied Units

# Individual Assistance Activity



	Individual	s and Househol	ds Program Activ	rity As Of: 3/	18/19	
		In Pas	st 7 Days	Cumulative		
		Applicants Approved	Amount Approved	Applicants Approved	Amount Approved	
	441	I3-AK Declared 01	-31-2019 End Of Reg	Period 04-01-2019		
	Housing Assistance	345	\$801,248.67	2,200	\$6,486,373.53	
	Other Needs Assistance	59	\$15,152.61	309	\$123,724.64	
	Total IHP	\$816	5,401.28	\$6,610	,098.17	
	Average IHP			\$2,	804	
	Total Max Grants				5	
Open Registration Period	441	19-AL Declared 03	-05-2019 End Of Reg	Period 05-06-2019		
1 0.1.00	Housing Assistance	50	\$282,875.09	90	\$700,126.85	
	Other Needs Assistance	24	\$59,460.68	34	\$74,501.94	
	Total IHP	\$342	2,335.77	\$774,628.79		
	Average IHP			\$7,	825	
	Total Max Grants			1	2	
	18 Declarations IHP Prog	rammatically Open -	Closed Registration *			
Other IHP Active	Housing Assistance	847	\$2,864,860.46			
Other IHF Active	Other Needs Assistance	387	\$716,913.82			
	Total IHP	\$3,58	1,774.28			
	Total IHP Approved in Past Week	¢ 4 7 4	0,511.33			



# FEMA's mission is helping people before, during, and after disasters.