FEMA National Watch Center Daily Operations Briefing Tuesday, December 20, 2022

8:30 a.m. ET



National Current Ops / Monitoring

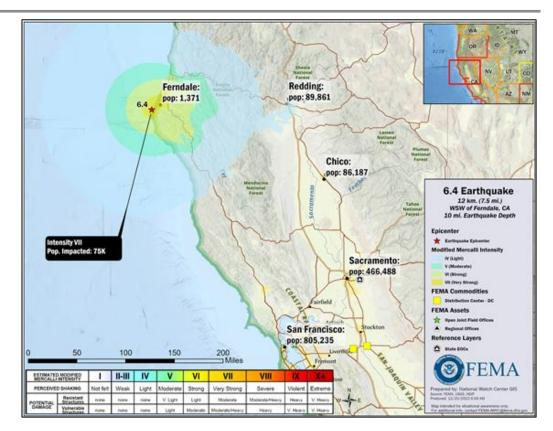
 New Significant Incidents / Ongoing Ops No significant incidents / operations 	 Hazard Monitoring Heavy Snow - Pacific Northwest and Northern Rockies Heavy Rain - Southeast Potential Heavy Rain and Snowmelt - Northeast Earthquake - Northern California
 Disaster Declaration Activity No new declaration activity 	 Event Monitoring No significant events



Earthquake M 6.4 EQ - Ferndale, CA

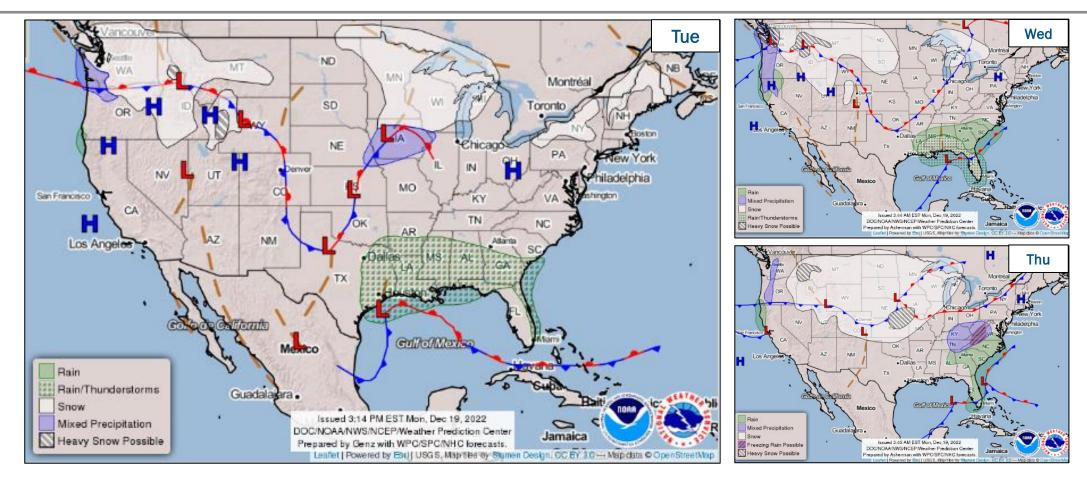
Situation: At 5:35 a.m. ET a magnitude 6.4 (MMI VII) earthquake occurred 7.7 miles west-southwest of Ferndale (Humboldt County), CA at a depth of 10 miles. A Green PAGER was issued for shaking-related fatalities. A Yellow PAGER alert was issued for shaking-related for economic losses. There have been no request for FEMA assistance. Region 9 and NWC will continue to monitor.

- Power outages have spiked in Humboldt County, impacting approximately 70k customers (DOE Eagle-I 7:30 am ET)
- Social Media has reported some unconfirmed structural damage and possible injuries
- CISA has reported no critical infrastructure impacts are expected



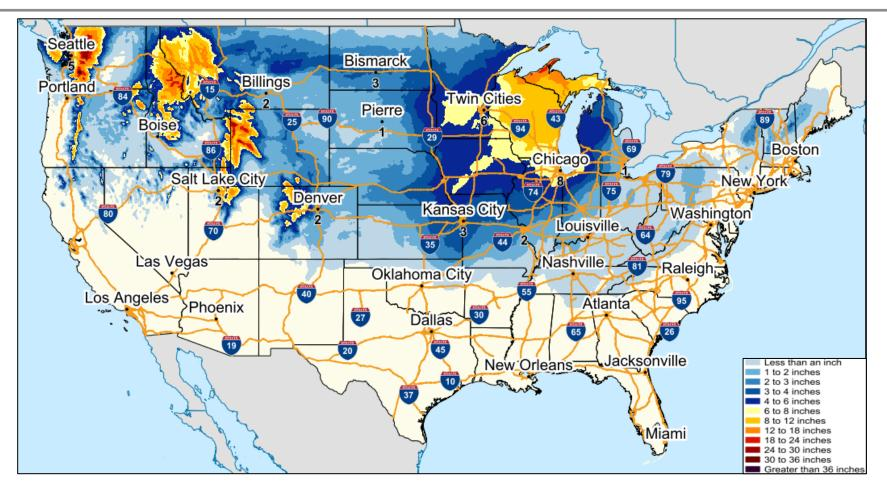


National Weather Forecast





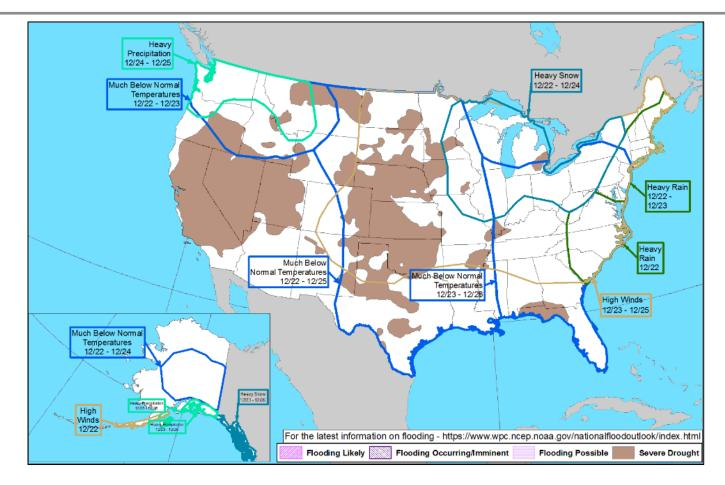
Forecast Snowfall





National Watch Center

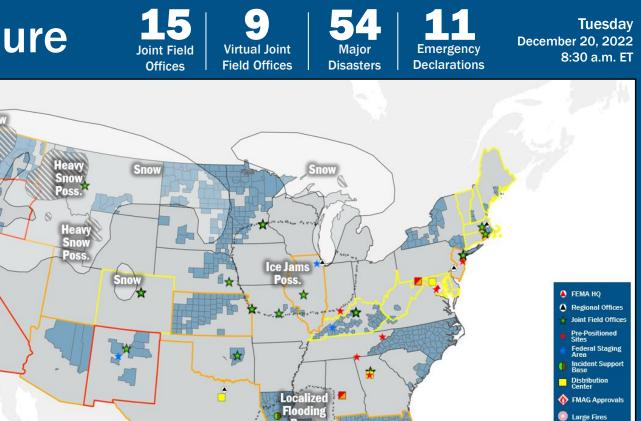
Hazards Outlook – Dec 22-26





FEMA Common Operating Picture

RECIONAL PREAKDOWN



Poss

FEMA HQ		IN-11V	R	EGIONAL E						
		пų	2-4 Teams Available			JFO/VJFO DR EM				
NWC NRCC		Red			2/0 2/3	5 5	0			
Monitoring	ø	Rostered			111	0/0	3	0		
			White	FL	IV	2/1	8	4		
FEMA	A RE	GIONS	Blue		V	2/0	4	0		
Watch		RRCC	Gold		VI	2/1 2/1	3	3		
Monitoring	_	Rostered	R-IN	/IATs	VIII		4	0		
Monitoring	-i-	Rostered			IX	0/1	6	0		
Monitoring		Rostered	≥ r reams	s Available	X	2/1	12	0		
Monitoring	IV	Rostered	1		-	-m				
Monitoring	v	Rostered				2 mm				
Monitoring	VI	Rostered	Ш			G_s				_
Monitoring	VII	Rostered	ш	Personnel		Sy the			iorage, AK 1638-AK	
Monitoring						and the		2000	sing Dec 23	
Monitoring	IX	Rostered	IV-1	FL	Alas	ka				
Monitoring	Х	Rostered	IV-2							
	Note	s:	10-2							
RWCs/RRCCs:	:: STATE EOCs:		ATE EOCS: V 1							
= NSTR	- CI - PI	0/NJ: Avian Influenza R: TC Fiona	VI-1	Personnel		\$	25			
	- K) - IL	Y/NM: Flooding : SW Border Bus Reception	VI-2	2	100000		na			
	- A2 - TX	Z/CO/NM: Wildfires K: Ongoing Operations	VII			5	7			
	= AS = H	S: Seismic Activity I: Sever Weather	VIII		ę		<			
	- W	A: European Green Crabs/	IX-1	Personnel	4	1				
			IX-2		Gua	m l				
	Shift EdGs VI-1 Personnel PR: Tc Fina VI-1 Personnel FI: Tc Ian VI-2 2 IL: SW Border Bus Reception and Coordination VI-2 2 AZ/CO/NM: Wildfires VII Sister Coordination KS: All Hazards VII VIII H: Swerweather VIII VIII OR: RSV & Influenza Surge IX-1 Personnel			.0						
Surge Capacity Force			Partially Mission	Fully Mission Capable (FMC) Partially Mission Capable (PMC)			ø.	2		
Rostered 7,692		Deployed 0	Not Mission Cap Deployed	able (NMC)	Ame	rican Samo:	a	Hawaii		

Ν-ΙΜΔΤς

IM Workforce

13,360 (-46) Assigned 4,266 (-6) Unavailable 5,200 (-104) Deployed

IM Cadre Availability ≤ 25% Availability

Civil Rights: 24% (28/117); Disability Integration: 13% (8/64); External Affairs: 24% (117/487); Environmental Planning and Historic Preservation: 21% (177/838); Field Leadership: 17% (25/143); Hazard Mitigation: 18% (221/1,233); Human Resources: 25% (41/165); Interagency Recovery Coordination: 25% (76/299); Operations: 17% (64/373); Public Assistance: 17% (374/2,229); Planning: 14% (69/477); Safety: 20% (15/74)

MERS	US&R	FCO
≥ 66%	≥ 66%	≤ 1 Type I
36 Assigned	28 Assigned	51 Assigned
O Unavailable	2 Unavailable	3 (+2) Unavailable
O Deployed	0 Deployed	41 (-1) (27 FCOR) Deployed
36 Available	26 Available	7 (-1) Available

Brandon, FL DR-4673-FL • N-IMAT White

RIV IMAT-1

State Activation
Full
Partial
Monitoring
Declared Countie

Puerto Rico/U.S. Virgin Islands

Joint Preliminary Damage Assessments

Region State / Incident	State /	Incident	IA Number of Counties			Start – End	
	mcident	PA	Requested	Complete	Start - Enu		
1/1	01/	Severe Storms, Tornadoes, and Floods	IA	0	0	N/A	
VI OK		Nov 4 and continuing		4	0	11/18 - TBD	



Declaration Requests in Process – 5

State / Tribe / Territory – Incident Description	Туре	IA	PA	НМ	Requested
OR – Wildfires and Straight-line Winds	EM		Х		Sep 9
GA – Flooding	DR	Х			Oct 4
UT – Severe Storms and Flooding	DR		Х	Х	Oct 19
CA – Heat Dome and Wildfires	DR	Х	Х	Х	Oct 26
Havasupai Tribe – Flooding	DR		Х	Х	Nov 30

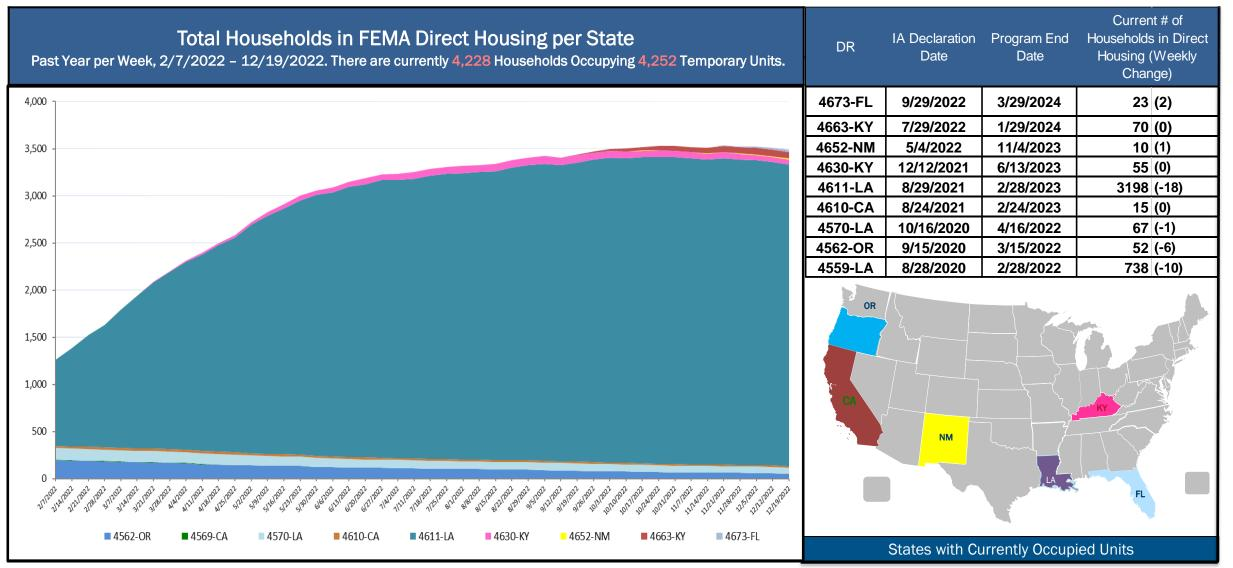


Public Assistance Grant Program

EMA

					pject Workshee ek, as of 12/19/2							
	Emerge	ncy Work			/ork	ork						
PA Category	A - Debris Removal	B - Protective Measures	C - Roads & Bridges	D - Water Control Facilities			- Public Utilities	G - Recreational or Other	H - Fire Management	Z - State Management	Total	
lumber Of PWs Obligated	27	287	86	8	57	57 30		27	0	62	584	
Federal Share Obligated	\$3,930,059.56	\$212,430,119.82	\$14,015,927.38	\$515,060	\$49,851,703.41		\$2,903,210.00 \$3,439,900.29		\$0	\$12,999,548.48	\$300,085,529.21	
	Public	Assistance (12/5/2022 thi)bligated pe rough 12/19/20						D-19 Oblig of 12/19/202			
\$500,000,00	00						Total Publi	c Assistance Ol	bligated: \$5	58,461,805,9	926	
\$450,000,00 \$400,000,00				🗖 Z - State Ma	-			This Wee	ek's PA Hi	ghlights		
\$350,000,00 \$300,000,00 \$250,000,00	00			G - Recreational or Other F - Public Utilities E - Public Buildings			 In 4481- WA \$74 Million obligated for Category B - Protective Measures 					
\$200,000,000 \$150,000,000 \$100,000,000 C - Roads & Bridges							 In 4496-MA \$27.6 Million obligated for Category B - Protective Measures 					
\$50,000,00 \$	50 Last'	Week Th	is Week	B - Protective Measures A - Debris Removal			 In 4502-DC \$15 Million obligated for Category B - Protective Measures 					

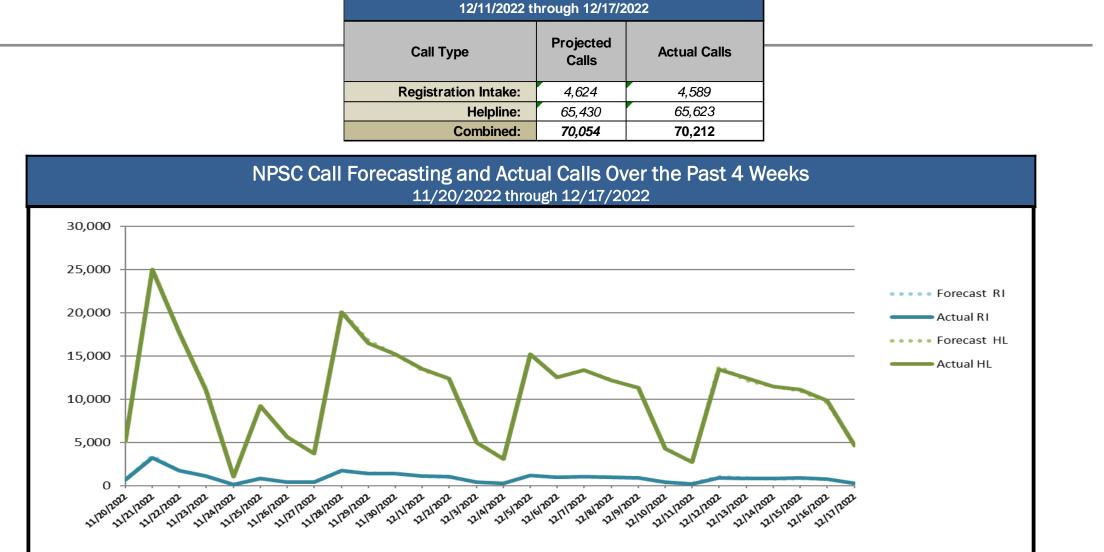
Direct Housing





National Watch Center

NPSC Call Activity

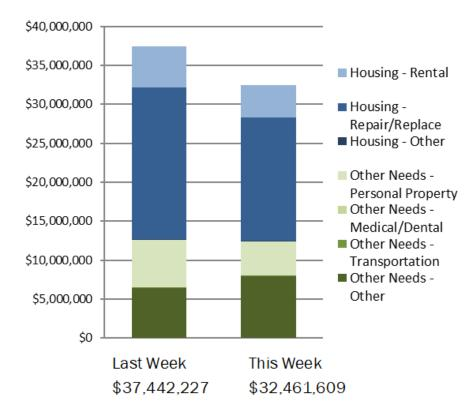


NPSC Call Activity in the Past Week



Individual Assistance Activity

IHP Approved per Category in the Past 2 Weeks – 12/5/2022 through 12/19/2022







Helping people before, during, and after disasters.



Scan to subscribe to this briefing.