FEMA National Watch Center

Daily Operations Briefing

Sunday, October 29, 2023 8:30 a.m. ET



National Current Ops / Monitoring

New Significant Incidents / Ongoing Ops

No significant incidents / operations

Hazard Monitoring

- Heavy Rain/Flash Flooding Southern Plains and Middle/Lower MS Valley
- Freezing Rain Central/Southern Plains
- Critical/Elevated Fire Weather California to the Southwest
- Tropical Activity:
 - Atlantic:
 - Post-Tropical Cyclone Tammy
 - Disturbance 1: High (70%)
 - Disturbance 2: Low (20%)
 - Eastern Pacific:
 - Tropical Depression Nineteen-E
 - Disturbance 1: Low (30%)

Disaster Declaration Activity

No new declaration activity

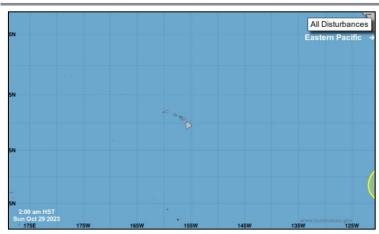
Event Monitoring

No significant events

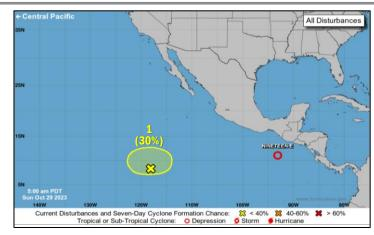


Tropical Outlook - Seven Day

Central Pacific Eastern Pacific Atlantic



No tropical cyclones are expected during the next 7 days

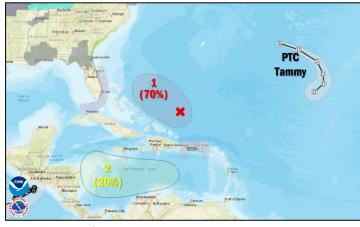


Tropical Depression Nineteen-E: (Advisory #3, as of 5:00 a.m. ET)

- Located 320 miles SW of San Salvador, El Salvador
- Forecast to begin moving NE by tonight
- Maximum sustained winds are near 35 mph

Disturbance 1: (As of 8:00 a.m. ET)

- Located more than 1,000 miles SSW of the southern tip of the Baja California peninsula
- Environmental conditions marginally conducive for slow development through the middle of the week
- Formation chance 48-hour: Low (near 10%); 7-day: Low (30%)



Post-Tropical Cyclone Tammy: (Advisory #40, as of 5:00 a.m. ET)

- Located 670 miles E of Bermuda
- A turn to the south is expected tonight
- This is the last public advisory by the National Hurricane Center

Disturbance 1: (As of 8:00 a.m. ET)

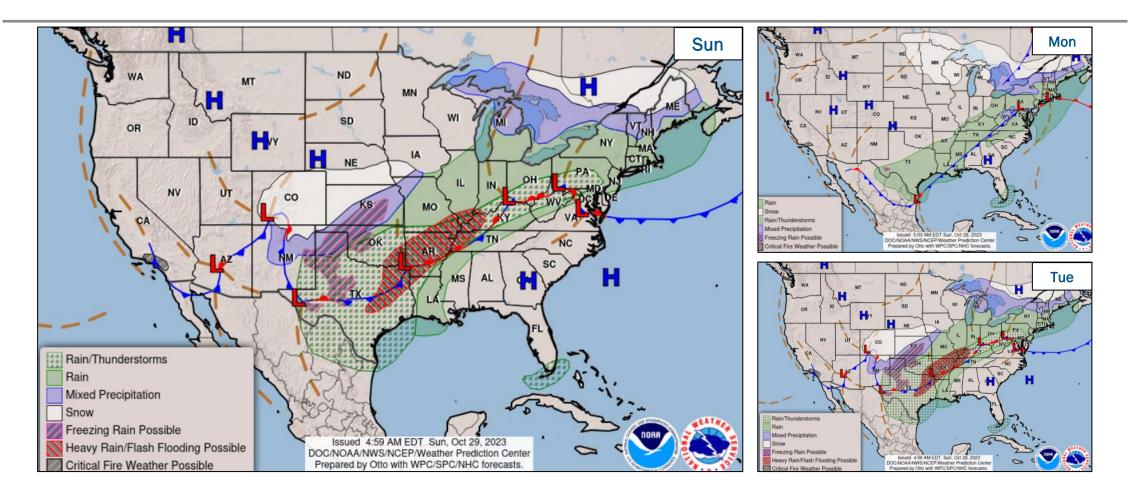
- Located a couple hundred miles E of southeastern Bahamas
- Short-lived TD or TS likely to form later today or tonight
- Formation chance 48-hour: High (70%); 7-day: High (70%)

Disturbance 2: (As of 8:00 a.m. ET)

- Located in SW Caribbean Sea
- Gradual development possible while moving W at 10 15 mph
- Formation chance 48-hour: Low (0%); 7-day: Low (20%)

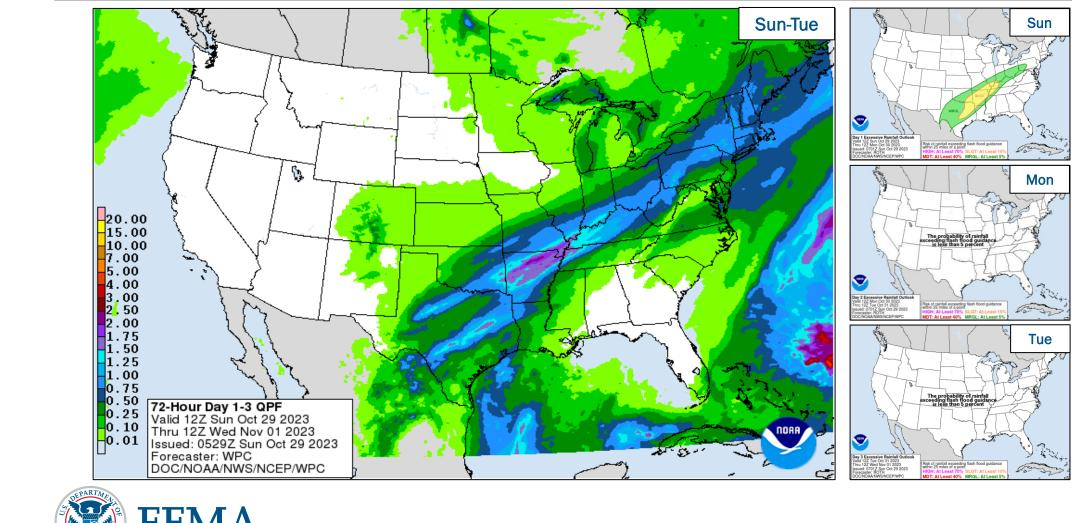


National Weather Forecast



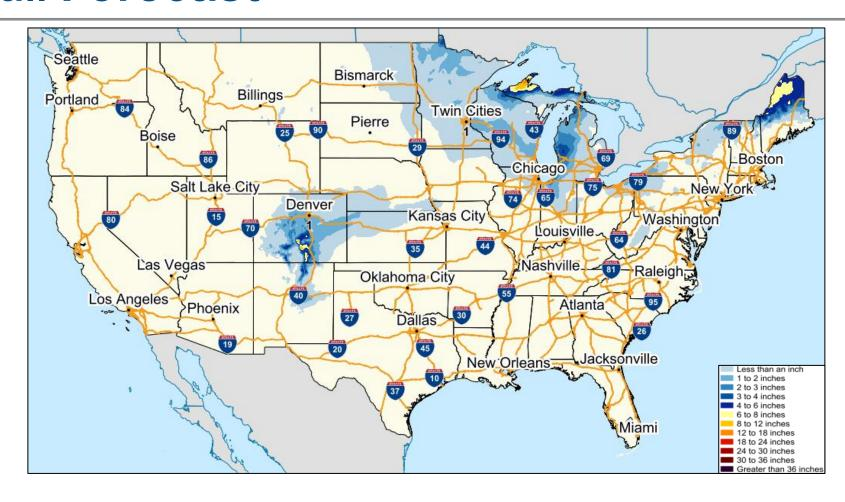


Precipitation & Excessive Rainfall



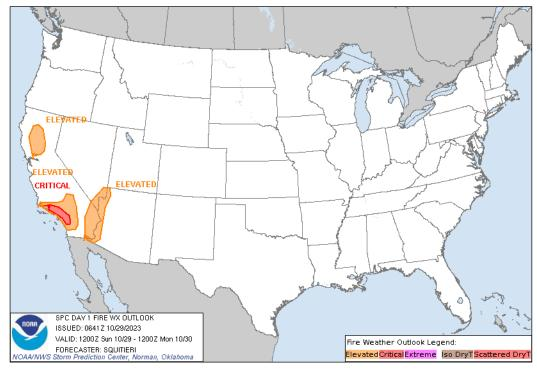


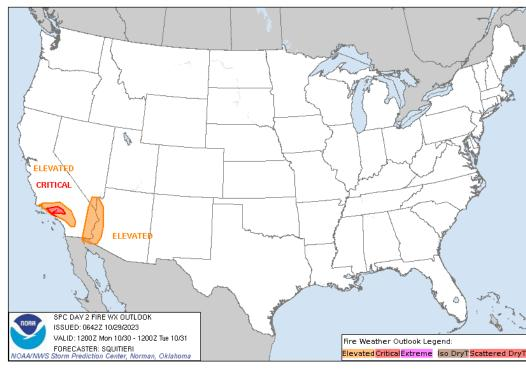
Snowfall Forecast





Fire Weather Outlook





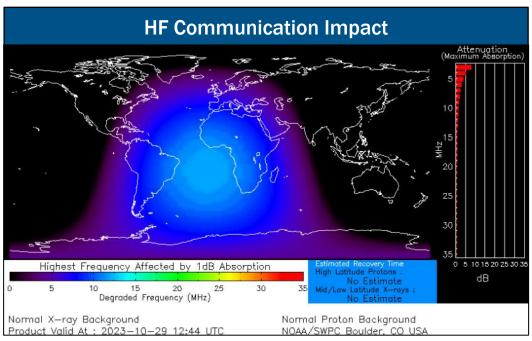
Today
Tomorrow




Space Weather Outlook

Minor	Space Weather Activity	Geomagnetic Storms	Solar Radiation	Radio Blackouts		
Past 24 Hours	Minor	G1	None	None		
Next 24 Hours	Minor	G1	None	None		

For further information on NOAA Space Weather Scales refer to: http://www.swpc.noaa.gov/noaa-scales-explanation For further information on Sunspot Activity refer to: https://www.swpc.noaa.gov/phenomena/sunspotssolar-cycle







FEMA Common Operating Picture

L8 + 6
int Field Virtual Joint

Field Offices

Offices

Suppor

Major Emergency
Disasters Declarations

Direct Housing Missions

RSF-Supported Disasters

REGIONAL BREAKDOWN Sunday N-IMATs **FEMA HQ** JFO/VJFO October 29, 2023 2-5 Teams Available **NWC** NRCC 0 8:30 a.m. ET Red Ш 0/0 Monitoring Activated 20 6/1 White 2/0 0 **FEMA REGIONS** VI 3/2 1 Blue 0 Watch RRCC VIII 0 Gold Rostered Monitoring IX 0/1 18 2 Rostered Monitoring HS DC 1/1 11 0 Monitoring Rostered **R-IMATs** Monitoring Rostered Elevated Regional Offices Monitoring Rostered ≥ 7 Teams Available Fire Wx. Monitoring Rostered Monitoring Rostered Monitoring Rostered Monitoring Rostered Washington, D.C. Alaska Ш DHS Coordination Х Rostered Monitoring Critical N-IMAT HS IV-1 2 / Personnel Fire Wx. Notes: Atlanta, GA STATE EOCs: IV-2 RWCs/RRCCs/IMATs: DR-4738-GA NRCC/N-IMATHS: MS: Severe Weather FL: TC Idalia R8 IMAT Reconstitutir Temporary Housing R6 IMAT-1: EM-3600-LA TX: Ongoing Threats CO: Avian Influenza/ VI-1 LA (Virtual) Fremont Co. Return to VI-2 AZ/CO: SW Border CA/HI/WA: Wildfires VII Personnel Partial CA/NV: TC Hilary Hawaii **Monitoring** MP: TC Bolaven DR-4724-HI VIII GA • R9 IMAT-2 IX-1 Personnel IX-2 HI Personnel **Surge Capacity Force** Little Rock, AR DR-4698-AR Denver, CO Baton Rouge, LA DR-4717-ND DR-4700-AR DR-4611-LA Deployed Rostered Closing Nov 9 · Closing Nov 9 Deployed Closing Nov 1 Puerto Rico/U.S. Virgin Islands American Samoa 8.398

IM Workforce

13,634 Assigned 4,279 (-15) Unavailable 5,935 (-21) Deployed

25% / 3,420 (+36) Available

IM Cadre Availability 14 Cadres ≤ 25% Availability

Civil Rights: 18% (25/140); Disability Integration: 18% (10/55); External Affairs: 23% (119/508); Environmental Planning and Historic Preservation: 17% (135/811); Field Leadership: 6% (8/136); Hazard Mitigation: 16% (190/1,218); Human Resources: 19% (34/178); Interagency Recovery Coordination: 18% (53/293); Logistics: 22% (332/1,517); Operations: 13% (43/340); Public Assistance: 9% (200/2,183); Planning 12% (54/469); Safety: 10% (8/82); Security: 18% (24/133)

MERS

36 Assigned

0 Unavailable 0 Deployed

36 Available

US&R

28 Assigned 2 Unavailable 0 Deployed

26 Available

FCO

50 Assigned 7 Unavailable 41 (27 FCOR) Deployed

2 Available

Joint Preliminary Damage Assessments

Region	State / Location	Incident	IA	Number o	Chart Fred	
			PA	Requested	Complete	Start – End
I MA	NAA	Flooding Sep 11-13	IA	2	2	10/10 - 10/27
	IVIA		PA	4	0	10/10 - TBD
PA	Flooding	IA	1	1	10/2 - 10/4	
	PA	Sep 9-10	PA	3	0	9/28 - TBD
WV	\\\\\\\\\\\\\\\\\\\\\\\\\\\\\\\\\\\\\\	Flooding	IA	5	5	9/19 - 9/21
	VVV	Aug 28-30	PA	4	0	10/16 - TBD



Declaration Requests in Process – 11

State / Tribe / Territory - Incident Description		IA	PA	НМ	Requested
MI - Flooding - APPEAL	DR		Х	Х	Jun 15
OH - Train Derailment	DR	Χ	Х	Х	Jul 3
UT – Flooding	DR		Х	Х	Aug 11
AR – Severe Storms and Flooding	DR	Χ	Х	Х	Aug 22
Inupiat Community of the Artic Slope (ICAS) – Severed Undersea Fiber Optic Line – APPEAL	EM		Х		Aug 23
NH - Severe Winter Storm and Snowstorm - APPEAL	DR		Х	Х	Sep 6
CA – Tropical Storm Hilary	DR		Х	Х	Sep 14
WA - Wildfires	DR	Χ	Х	Х	Oct 4
MI – Severe Storms, Tornadoes, and Flooding	DR	Χ	Х	Х	Oct 18
KY – Severe Storms, Tornadoes, Straight-Line Winds, and Flooding – APPEAL	DR	Х		Х	Oct 23
WV – Severe Storms, Flooding, Landslides, and Mudslides	DR	Х		Х	Oct 25





Helping people before, during, and after disasters.



Scan to subscribe to this briefing.