FEMA National Watch Center Daily Operations Briefing Thursday, October 17, 2024 8:30 a.m. ET



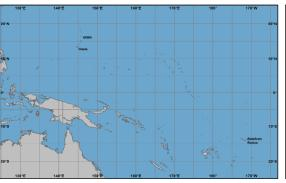
National Current Ops / Monitoring

 New Significant Incidents / Ongoing Ops Invest AL94 - Atlantic TC Milton / TC Helene - Southeast and Mid-Atlantic 	 Hazard Monitoring Critical Fire Weather - Central to Northern Plains Tropical Activity: Atlantic: Disturbance 1: (AL94): Low (30%) Disturbance 2: Low (20%) Eastern Pacific: Disturbance 1: Low (20%)
 Disaster Declaration Activity Approval: Major Disaster Declaration – AK Two Amendments Issued 	 Event Monitoring No new significant events



Tropical Outlook

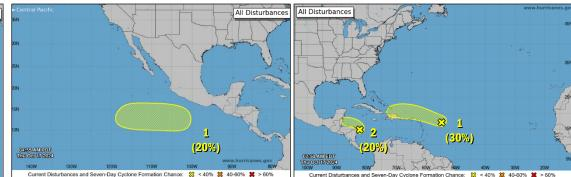
Western Pacific



- No tropical cyclones are expected in the next seven days.
- **Central Pacific** No Disturbances Tropical cyclone activity is not expected during the next 7 days between 140W and 180. 01:25 AM HST Thu Oct 17 2024
- No tropical cyclones are expected in the next seven days.

Eastern Pacific





Disturbance 1: (as of 8:00 a.m. ET)

Current Disturbances

- Located offshore of SW Mexico
- Gradual development is possible
- Formation chance: 48-hour Low (near 0%); 7-day - Low (20%)

Disturbance 1 (AL94): (as of 8:00 a.m. ET)

- Located over the central tropical Atlantic
- Moving WNW
- Conditions appear only marginally conducive for slow development

Chance: 💥 < 40% 💥 40-60% 💥 > 60

Formation chance: 48-hour – Low (20%); 7-day - Low (30%)

Disturbance 2: (as of 8:00 a.m. ET)

- Located over the W of the Caribbean Sea
- Gradual development is possible
- Formation chance: 48-hour Low (20%); 7-day - Low (20%)



Invest AL94 – Atlantic

Situation: A Tropical Disturbance has been identified in the Atlantic Ocean that may impact Puerto Rico and the U.S. Virgin Islands in the next several days.

State / Local Preparations:

- Puerto Rico EOC at Normal Operations
- U.S. Virgin Islands EOC at Normal Operations

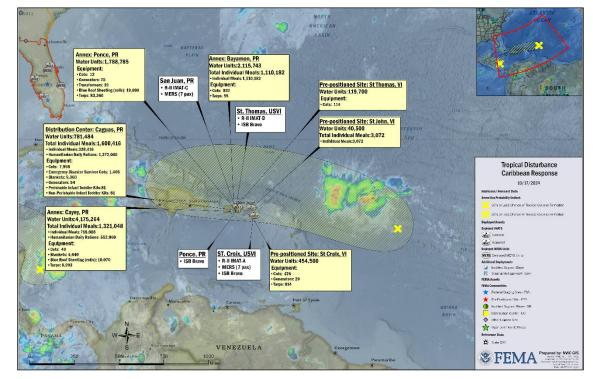
FEMA Region II Preparations: (FEMA RII SPOTREP, as of 12:13 p.m. ET, Oct 16)

- RWC is at Monitoring; RRCC is Level III
 - ESFs: 1,2,3,5,6,7,8,11,12,13,14,15, Defense Coordinating Element (DCE), Hurricane Program Manager, and RGO support activated
- Region II-IMAT deployed to USVI and PR with Command-and-Control Support Package
 - IMAT A: Invest 94L St. Croix, USVI
 - IMAT B: Invest 94L St. Thomas, USVI
 - IMAT C: Puerto Rico

FEMA HQ Preparations:

NWC is Monitoring; NRCC at Level I (TC Helene & TC Milton)

NWC will continue to monitor in coordination with FEMA Region II, with continued reporting twice daily in the FEMA National Situation Report (5:00 p.m. ET / 3:00 a.m. ET) and the FEMA Daily Operations Briefing (8:30 a.m. ET).





TC Milton /TC Helene

Situation: Locally executed, state managed, and federally supported operations continue.

Lifelines: (TC Helene & Milton SLB, as of 6:00 p.m. ET, Oct 16)

Safety & Security:

- FL: Mandatory evacuations lifted (FLDisaster and Manatee Co, as of 6:15 a.m. ET)
- Voluntary evacuations continue in Hernando, Lake, Miami-Dade, Pasco, and Sumter counties
- NC: Voluntary evacuations continue for 2 counties

Food, Hydration, Shelter: (ARC Midnight Shelter Report, as of 6:54 a.m. ET, Oct 17)

- FL: 13 shelter / 894 (-92) occupants (TC Milton)
- FL: 7 (-1) shelter / 361 (+27) occupants (TC Helene)
- GA: 3 shelters / 123 (-9) occupants
- NC: 13 shelters / 540 (-30) occupants Health & Medical:
- NC: 95 confirmed fatalities

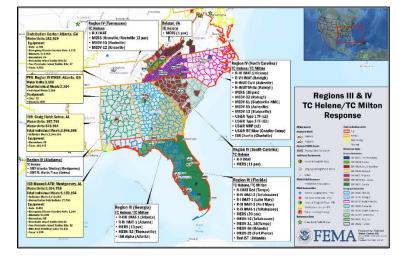
Water Systems:

- FL: 169 (+2) Boil Water notices affecting 255k (-213) customers; wastewater system assessments ongoing
- GA: 197 active Boil Water Notices; restoration ongoing
- NC: 34 (-2) Active Boil Water Notices affecting 211 (-79k) customers; restoration ongoing
- TN: EPA, USACE, and FEMA working with Elk Mills Community and Erwin WWTP for water sampling

Energy: (DOE Eagle-I, as of 7:30 a.m. ET, Oct 17)

- GA: 2k (-2k) / less than 1% customers without power
- NC: 8k (-2k) / less than 1% customers without power
- Communications:
- GA: Communication is intermittent throughout the state but improving
- NC: FEMA communications resources are supporting western NC
- TN: 4% of cellular sited down across the impacted area





Transportation:

- NC: 562 (-11) roads closed: 2 (-1) Interstates, 38 US routes, 50 (-2) state routes, and 472 (-8) secondary routes
- TN: 6 bridges remain closed

Hazardous Materials:

 NC: 362 (+23) potential hazardous material incident locations reported; 185 assessments complete

State / Tribal Response:

- FL: SEOC at Full Activation (TC Helene)
- FEMA-4828-DR-FL and FEMA-4834-DR-FL approved
- GA: SEOC at Partial Activation (TC Helene)
- FEMA-4830-DR-GA approved
- NC: SEOC at Full Activation (TC Helene)
- FEMA-4827-DR-NC approved
- TN: SEOC at Partial Activation (TC Helene)
 - FEMA-4832-DR-TN approved



FEMA / Federal Response:

- FEMA RIII: RRCC is Rostered; LNOs deployed to VDEM
- FEMA RIV: RRCC activated to Level II
- HQ: NWC is Monitoring; NRCC is at Level I IMAT:
- N-IMAT Red deployed to Tampa, FL
- N-IMAT White deployed to Raleigh, NC
- N-IMAT Blue deployed to Tallahassee, FL
- N-IMAT Gold deployed to Raleigh/Asheville, NC
- FEMA Region I IMAT deployed to Orlando, FL
- FEMA Region III IMAT deployed to Raleigh, NC
- FEMA Region IV IMAT-1 deployed to Alpharetta, GA
- FEMA Region IV IMAT -2 deployed to FL SEOC
- FEMA Region V IMAT deployed to West Columbia, SC
- FEMA Region VI IMAT-2 deployed to Ft. Myers, FL
- FEMA Region VII IMAT deployed to Raleigh, NC
- FEMA Region VIII IMAT deployed to Atlanta, GA
- FEMA Region IX IMAT-1 deployed to Tallahassee, FL
- FEMA Region X IMAT deployed to Nashville, TN

Logistics:

- SMT Atlanta and SMT Sterling deployed to Montgomery, AL
- SMT Tracy deployed to Selma, AL
- ISB Team Alpha deployed to Atlanta, GA
- ISB Team Charlie deployed to Charlotte, NC

US&R:

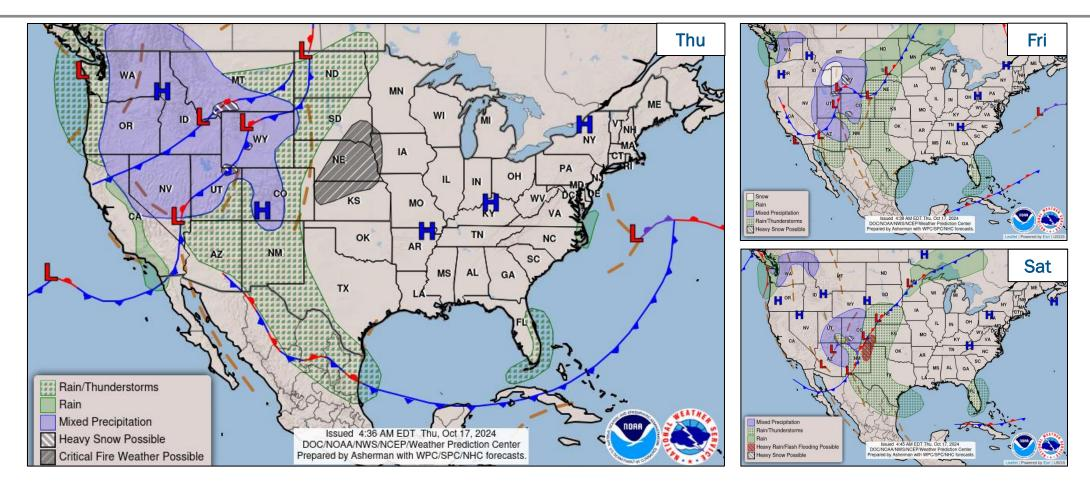
- 23 US&R Task Forces deployed nationwide
- Incident Support Team (IST) Blue deployed to NC/TN
- Incident Support Team (IST) Red deployed to FL

MERS:

- MERS assets deployed to FL, GA, NC, and TN
- Additional MERS teams on standby

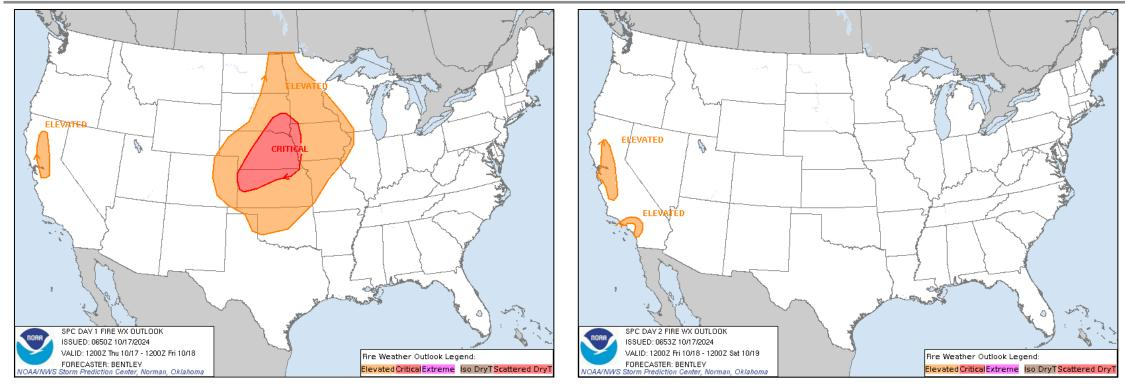
NWC will continue to monitor in coordination with FEMA Region IV, with continued reporting twice daily in the FEMA National Situation Report (5:00 p.m. ET / 3:00 a.m. ET) and the FEMA Daily Operations Briefing (8:30 a.m. ET).

National Weather Forecast





Fire Weather Outlook



Today

Tomorrow



Wildfire Summary

Fire Name	FMAG #	Acres Percent		Evoquationa	Struct	Fatalities /				
(County, ST)		Burned Contained	Evacuations	Threatened	Damaged	Destroyed	Injuries			
Elk Fire	5539-FM-WY			92,487	000/	M: 499	H: 2,500	H: 0	H: 3	
(Sheridan, WY)		(+506)	06) 28%	V: 0	0: 250	0:0	0: 15	0/6		

(Evacuations: M = Mandatory / V = Voluntary; Structures: H = Homes and Mixed Commercial/Residential / O = Non-residential Commercial/Other Minor Structures)



FEMA Common Operating Picture

30 12+17 4 Joint Field Virtual Joint Major Emergency ū Field Offices Offices Disasters Declarations

Direct Housing RSF-Supported Missions Disasters

Joint Recovery Offices

💧 FEMA HO

loint

Regional Offices

Field Offices

Joint Recovery Offices

Direct Housin

Mission

Missions

Rase

Center

Large Fires

Distribution

Active RSF

Pre-Positione

Federal Staging

Incident Support

Temporary Housing

Storage Area/Site

Staging Manageme

State Activation

Full

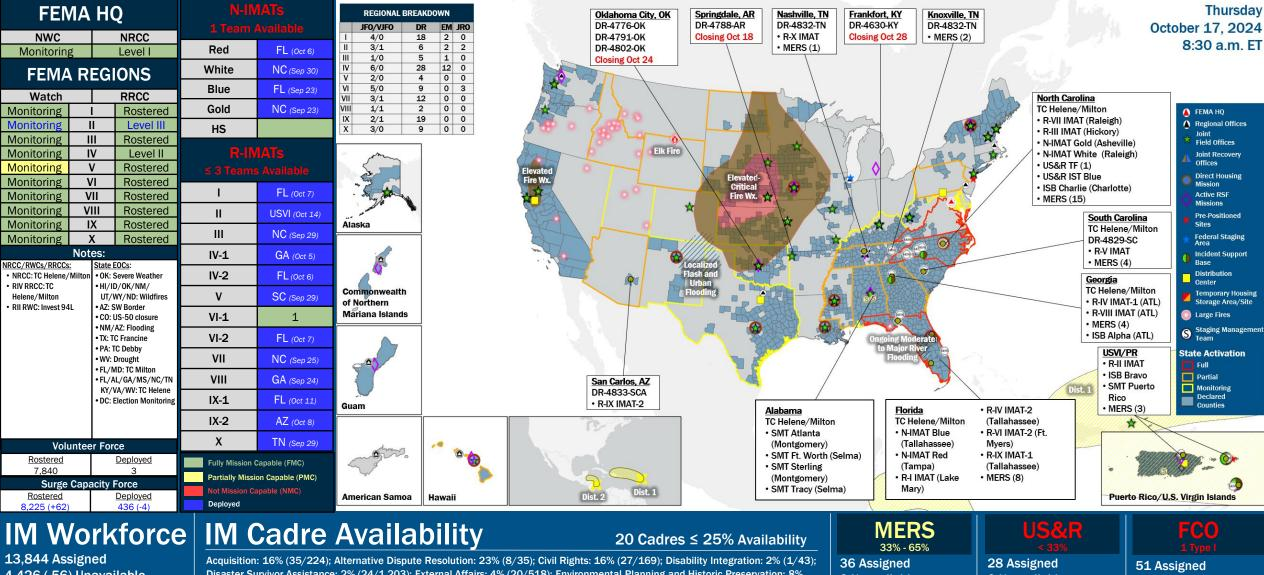
Partial

Monitoring

Declared Counties

Thursday

8:30 a.m. ET



4.426 (-56) Unavailable 8,541 (+36) Deployed

6% / 877 (+20) Available

Disaster Survivor Assistance: 2% (24/1,203); External Affairs: 4% (20/518); Environmental Planning and Historic Preservation: 8% (69/824); Field Leadership: 7% (10/149); Financial Management: 15% (35/238); Hazard Mitigation: 2% (29/1,207); Human Resources: 4% (7/172); Individual Assistance: 0% (11/2,579); Interagency Recovery Coordination: 22% (70/320); Information Technology: 6% (42/681); Logistics: 1% (17/1,611); Operations: 5% (17/340); Public Assistance: 11% (256/2,260); Planning: 3% (12/445); Safety: 1% (1/94); Security: 11% (15/136)

MERS	US&R	FCO
33% - 65%	< 33%	1 Type I
36 Assigned	28 Assigned	51 Assigned
D Unavailable	O Unavailable	4 Unavailable
23 (+1) Deployed	23 Deployed	46 (34 FCOR) Deployed
13 (-1) Available	5 Available	1 Available

Joint Preliminary Damage Assessments

Region	State / Location	Incident	IA PA	Number of Coun	Start – End	
		Tropical Storm Helene	IA	Requested 2	Complete 0	10/15 - TBD
III WV	Sep 26-27	PA	0	0	N/A	
11/		Tropical Cyclone Helene	IA	0	0	N/A
IV KY	Sep 26	PA	35	17	10/9 - TBD	
X CCT*	Swawilla Fire and Bridge Creek Fire	IA	0	0	N/A	
		Jul 14 to Aug 21	PA	1	1 (+1)	10/7 - 10/16

*Confederated Tribe of the Colville Reservation



Declaration Requests in Process – 11

State / Tribe / Territory – Incident Description	Туре	IA	PA	НМ	Requested
OH – Train Derailment	DR	Х	X	Х	Jul 3, 2023
NY – Severe Storms, Tornadoes, Straight-line Winds, and Flooding	EM		X		Jul 20
NE – Severe Storms, Straight-line Winds, Tornadoes, and Flooding	DR		X	Х	Aug 29
MI – Severe Storm and Tornadoes (APPEAL)	DR	Х		Х	Sep 11
CRST* – Severe Storms, Straight-line Winds, and Flooding	DR	Х	X	Х	Sep 12
USVI – Tropical Storm Ernesto	DR		X	Х	Sep 13
NY – Severe Storms, Straight -Line Winds and Flooding	DR	Х	X	Х	Sep 18
AK – Flooding – APPROVED	DR	Х	X	Х	Sep 19
HT** – Flooding	DR	Х	X	Х	Sep 20
CA – Park Fire and Borel Fire	DR	Х		Х	Sep 24
CTM*** – Severe Storm and Straight-line Winds	DR	Х		Х	Oct 7
ID – Gwen Fire	DR	Х		Х	Oct 9

*Cheyenne River Sioux Tribe, **Havasupai Tribe, ***Crow Tribe of Montana



Declaration Approval – Alaska

Declaration Type: Disaster Declaration – FEMA-4836-DR-AK Date Requested: Sep 19

Date Approved: Oct 16 Incident: Flooding Incident Period: Aug 5-6,2024

Provides:

- IA/PA: 1 city and 1 Borough
- Hazard Mitigation: Statewide

FCO: Lance E. Davis






Declaration Amendments

Declaration	Number	Issued	Action
FEMA-4830-DR-GA	7	Oct 16	Adds 1 county for Individual Assistance, 2 counties for Public Assistance (permanent work, Cat C-G), and 2 counties for Public Assistance
FEMA-4834-DR-FL	2	Oct 16	Adds 31 counties and the Miccosukee Tribe of Indians of Florida for Public Assistance (permanent work, Cat C-G)



Great ShakeOut Drill

Situation: This year's international ShakeOut Day is scheduled for October 17 for millions of people across the world to practice earthquake safety. Participation is encouraged and registration is available any day of the year for the ShakeOut Drill. The drill will be held at 10:17 a.m. local time and you can register at Great ShakeOut Earthquake Drills - Select Your ShakeOut Region







Helping people before, during, and after disasters.



Scan to subscribe to this briefing.