

## FEMA Daily Operations Briefing Monday, July 20, 2020 8:30 a.m. ET

### National Current Operations & Monitoring



#### Significant Incidents or Threats:

- Severe thunderstorms possible Central/Northern Plains
- Heavy rain and flash flooding possible Northern/Central Plains and Upper/Middle Mississippi Valleys
- COVID-19

#### Tropical Activity:

- Atlantic:
  - Disturbance 1: Low (20%)
  - Disturbance 2: Low (20%)
  - Disturbance 3: Low (10%)
- Eastern Pacific:
  - Tropical Depression Seven-E
  - Disturbance 1: High (90%)
- Central Pacific: Disturbance 1 in Eastern Pacific moving towards Central Pacific
- Western Pacific: No activity affecting U.S. interests

#### Declaration Activity: None

### Tropical Outlook – Atlantic



#### Disturbance 1 (as of 8:00 a.m. ET)

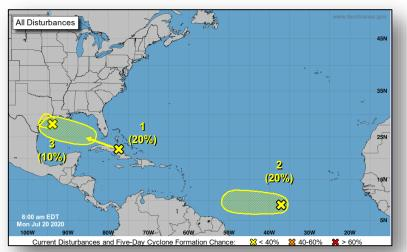
- Located over the Bahamas, central and eastern Cuba, and adjacent Atlantic waters
- Expected to move WNW through the Straits of Florida today, over the southeastern Gulf of Mexico by Tuesday, across the central Gulf on Wednesday, and reach the northwestern Gulf on Thursday
- Could become a little more conducive for development once it reaches the Gulf of Mexico
- Formation chance through 48 hours: Low (10%)
- Formation chance through 5 days: Low (20%)

#### Disturbance 2 (as of 8:00 a.m. ET)

- 1,000 miles WSW of Cabo Verde Islands
- Moving W at 10-15 mph
- Expected to be marginally conducive for development during the next few days
- Formation chance through 48 hours: Low (20%)
- Formation chance through 5 days: Low (20%)

#### Disturbance 3 (as of 8:00 a.m. ET)

- Located over northwestern Gulf of Mexico
- Little additional development is expected before it moves inland over Texas tonight or Tuesday
- Formation chance through 48 hours: Low (10%)
- Formation chance through 5 days: Low (10%)




### Tropical Outlook – Eastern Pacific



#### Tropical Depression Seven-E (Advisory #1 as of 5:00 a.m. ET)

- 1,300 miles WSW of the southern tip of the Baja California peninsula
- Moving NW at 12 mph
- Maximum sustained winds 35 mph
- Little change in strength is forecast during the next 48 hours
- Expected to be a short-lived tropical cyclone that will degenerate into a remnant low by Tuesday morning

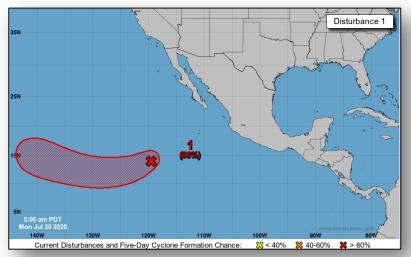


### Tropical Outlook – Eastern Pacific



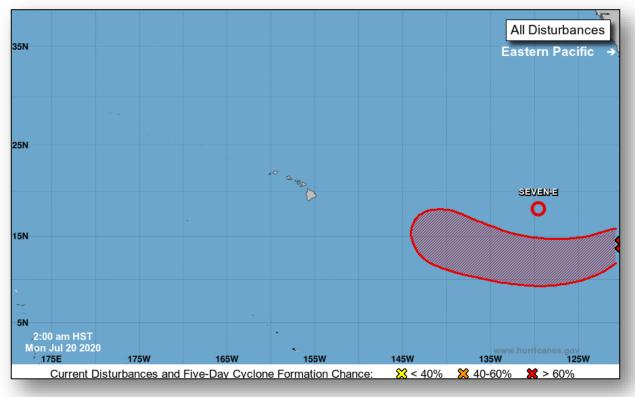
#### Disturbance 1 (as of 8:00 a.m. ET)

- 850 miles SW of the southern tip of the Baja California peninsula
- Moving WSW and then W at 10-15 mph
- · Conditions are conducive for additional development
- Tropical depression or tropical storm is likely to form during the next day or two
- Formation chance through 48 hours: High (70%)
- Formation chance through 5 days: High (90%)



### Tropical Outlook – Central Pacific





### COVID-19 Update



**Situation:** Upward trajectory in COVID-19 case count continues across 27 states, with 15 states in a plateau status. 30,220 Federal employees deployed / activated; 2,278 FEMA employees deployed.

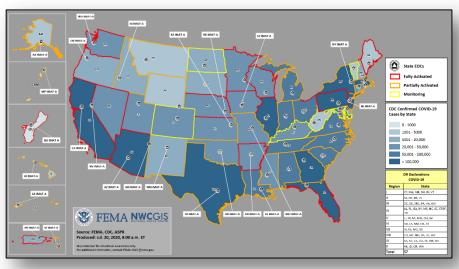
Nationwide Testing: 46,551,605 cumulative as of July 17

COVID-19 positive cases continue to increase globally (CDC COVID-19 Response Update as of July 19)

- Confirmed Cases of COVID-19
  - o United States: 3,698,161 (+66,574)
  - o Worldwide: 13,876,441 (+259,848)
- Deaths caused by COVID-19
  - United States: 139,659 (+877)
  - Worldwide: 593,087 (+7,360)

#### **Response:**

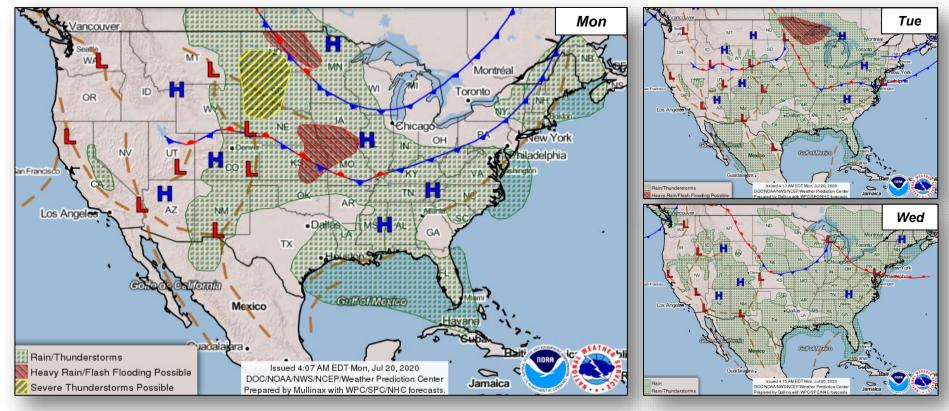
- NRCC at Level I
- Regions I, II, III, VI, & X RRCCs at Level III
- Regions VII, VIII, & IX RRCCs are rostered
- Regions IV, VII, VIII, & IX COVID-19 response being worked from the Virtual JFO
- NWC, all RWCs, and MOCs are monitoring



(COVID-19 SLB, July 17)

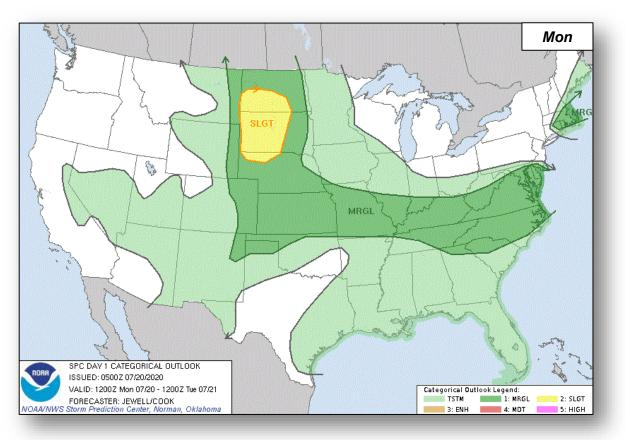
### National Weather Forecast

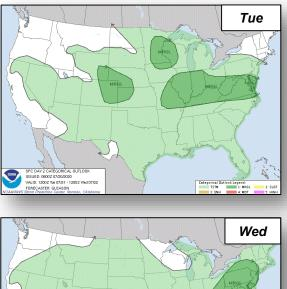




### Severe Weather Outlook



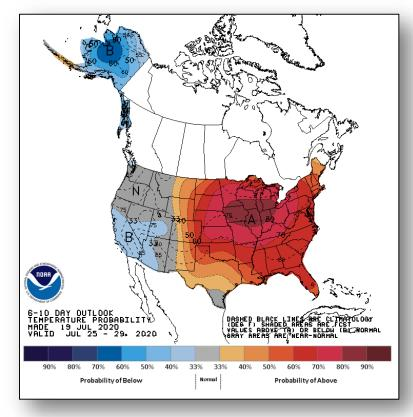




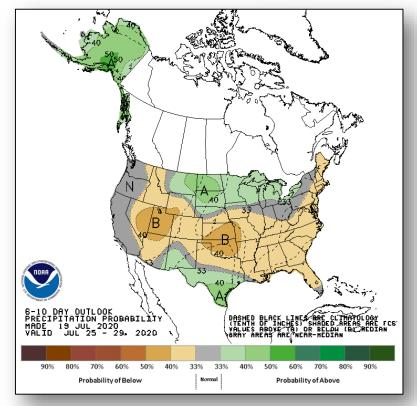


### Long Range Outlooks – July 25-29





#### 6-10 Day Temperature Probability




#### 6-10 Day Precipitation Probability

### Space Weather



	Space Weather Activity	Geomagnetic Storms	Solar Radiation	Radio Blackouts				
Past 24 Hours	None	None	None	None				
Next 24 Hours	None	None	None	None				
For further information on NOAA Space Weather Scales refer to: <u>http://www.swpc.noaa.gov/noaa-scales-explanation</u>								





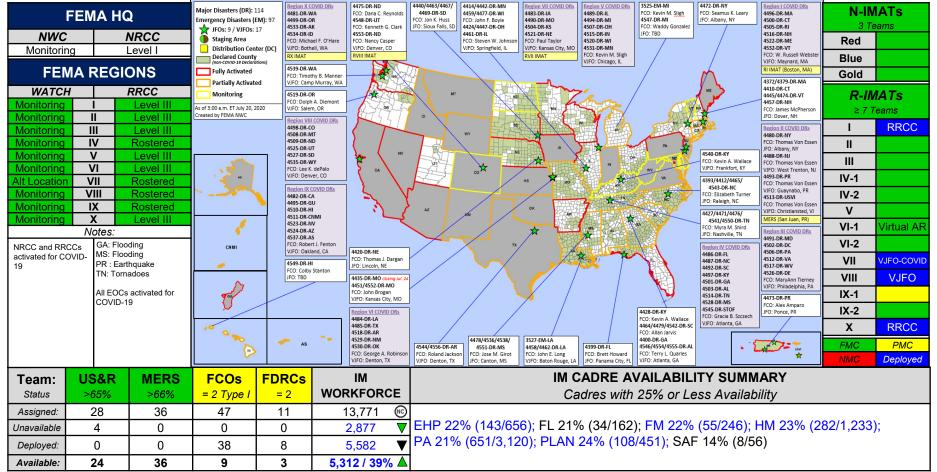
### Declaration Requests in Process – 3



State / Tribe / Territory – Incident Description	Туре	IA	PA	НМ	Requested
Poarch Band of Creek Indians – COVID-19 Pandemic		Х	Х		May 15
MS – Tropical Storm Cristobal	DR		Х	Х	Jul 7
LA – Severe Storm and Tornadoes	DR		Х	Х	Jul 10

### FEMA Common Operating Picture







# FEMA's mission is helping people before, during, and after disasters.

Click here to subscribe to this briefing.