FEMA National Watch Center

Daily Operations Briefing

Friday, July 12, 2024 8:30 a.m. ET



National Current Ops / Monitoring

New Significant Incidents / Ongoing Ops

No significant incidents / operations

Hazard Monitoring

- Heavy Rain / Flash Flooding Southeast to Northeast
- Critical Fire Weather Oregon and Nevada
- Tropical Activity
 - Atlantic:
 - Disturbance 1: Low (near 0%)
 - Eastern Pacific:
 - Disturbance 1: Low (10%)

Disaster Declaration Activity

Three amendments issued

Event Monitoring

No significant events



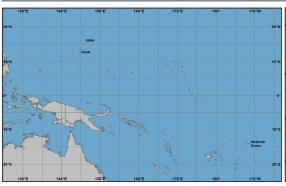
Tropical Outlook

Western Pacific

Central Pacific

Eastern Pacific

Atlantic



All Disturbances
Eastern Pacific

SN

SN

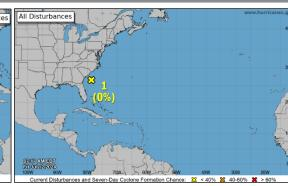
SN

SN

SN

200 am HST Fri July 12 2024 175W 165W 155W 145W 120W 120W





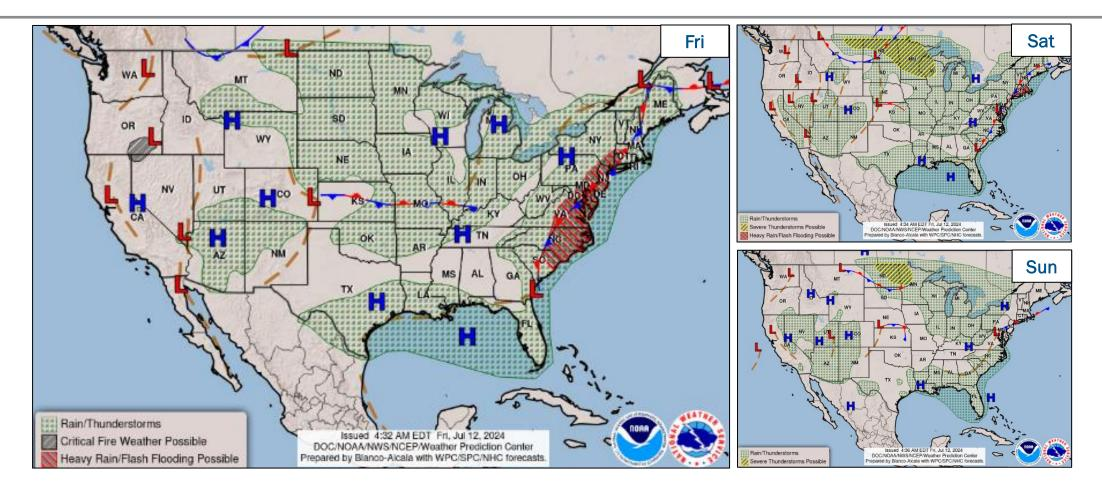
- No areas of concern for Guam, the Commonwealth of the Northern Mariana Islands or American Samoa
- No tropical cyclones expected during the next 7 days
- For details on Disturbance 1, see Eastern Pacific
- Disturbance 1: (as of 8:00 a.m. ET)
- Located in the far eastern Pacific
- Conditions are forecast to be marginally conducive for some slow development
- Formation chance: 48 hour: Low (near 0%); 7-day: Low (10%)

Disturbance 1: (as of 8:00 a.m. ET)

- Located approximately one hundred miles off the coast of South Carolina
- Environmental conditions do not appear favorable for much additional development
- Formation chance: 48 hour: Low (near 0%);7-day: Low (near 0%)

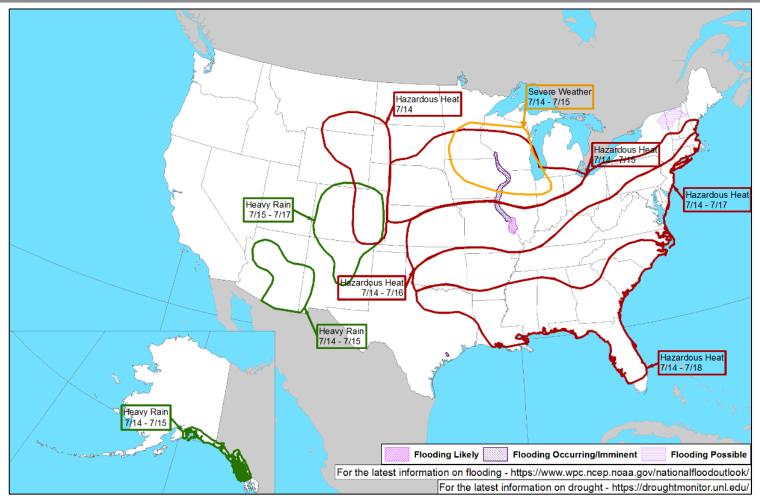


National Weather Forecast



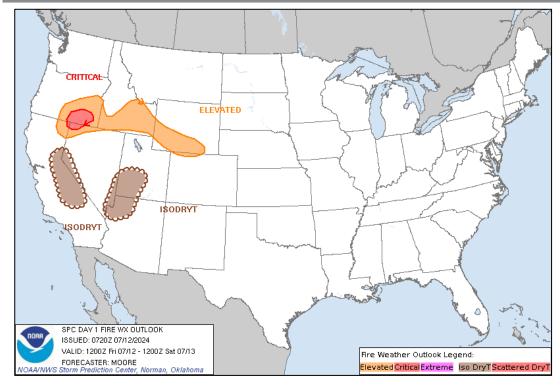


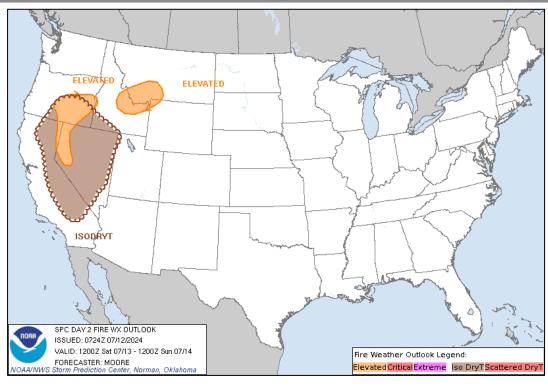
Hazards Outlook – Jul 14-18





Fire Weather Outlook





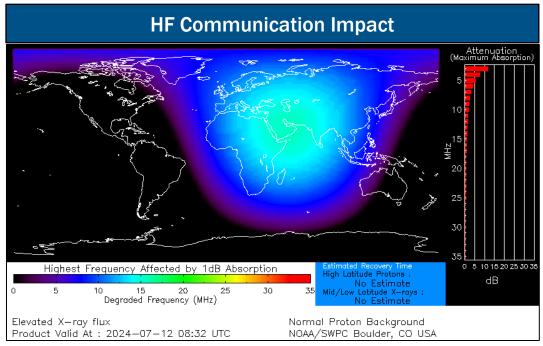
Today




Space Weather Outlook

Minor	Space Weather Activity	Geomagnetic Storms	Solar Radiation	Radio Blackouts	
Past 24 Hours	Minor	None	None	R1	
Next 24 Hours	Minor	None	None	R1	

For further information on NOAA Space Weather Scales refer to: http://www.swpc.noaa.gov/noaa-scales-explanation For further information on Sunspot Activity refer to: https://www.swpc.noaa.gov/phenomena/sunspotssolar-cycle







Wildfire Summary

Fire Name FMAG #		Acres	Percent	Combined	Combined S	Fatalities /		
(County, ST)	FIVIAG #	Burned	Contained	Evacuations	Threatened	Damaged	Destroyed	Injuries
Silver King Fire (Piute, UT)	5504-FM-UT	14,581 (+1,760)	2% (+2)	M: 45	Н: 90	H: 0	H: 0	0/2
				V: 0	0: 21 (-4)	O: 0	O: 4 (+3)	
Larch Creek Fire (Wasco County, OR)	5506-FM-OR	10,008 (+2,906)	0%	M: 1,071	H: 1,071 (+79)	H: 0	H: 0	0 (0 (10)
				V: UNK	O: 0	0: 0	0: 6 (+6)	0/2(+2)

(Evacuations: M = Mandatory / V = Voluntary; Structures: H = Homes and Mixed Commercial/Residential / O = Non-residential Commercial/Other Minor Structures)



FEMA Common Operating Picture

Joint Field **Virtual Joint**

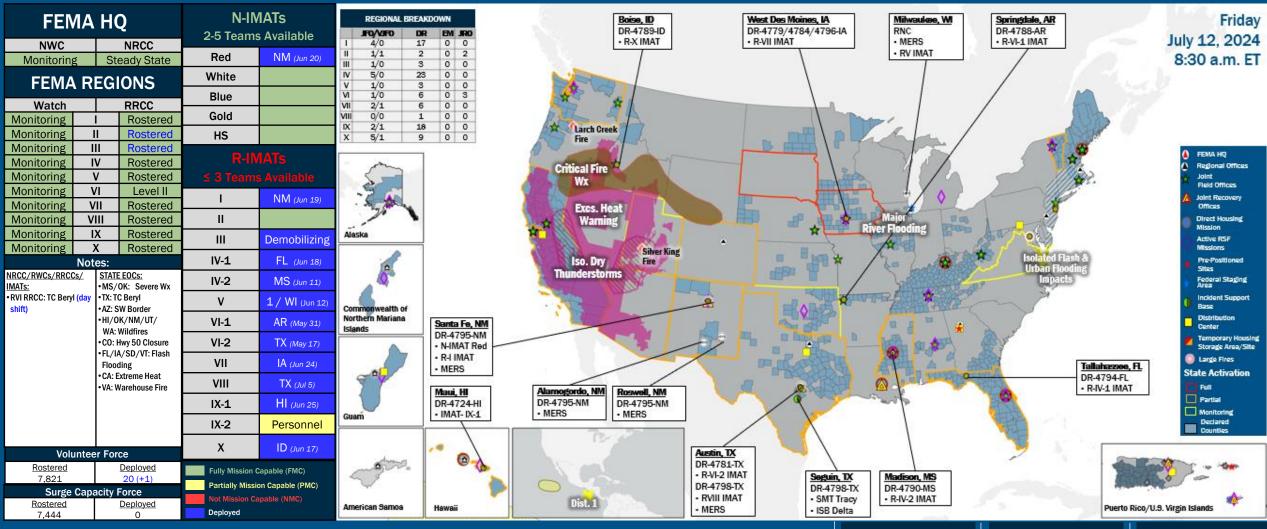
18 Cadres ≤ 25% Availability

Field Offices

Major **Emergency Disasters Declarations** **Direct Housing RSF-Supported** Missions

Disasters

Joint Recovery Offices



Offices

IM Workforce

13,501 (+2) Assigned 5,013 (+10) Unavailable 6,363 (-50) Deployed

16% (+1) / 2,125 (+42) Available

IM Cadre Availability

Alternative Dispute Resolution: 20% (7/35); Civil Rights: 22% (35/158); Disability Integration: 6% (3/47); External Affairs: 17% (89/515); Environmental Planning and Historic Preservation: 10% (80/773); Field Leadership: 11% (16/142); Financial

Management: 24% (55/221); Hazard Mitigation: 12% (156/1,257); Human Resources: 8% (13/172); Individual Assistance: 9% (226/2,517); Interagency Recovery Coordination: 23% (72/309); Information Technology: 15% (96/646); Logistics: 12% (181/1,553); Operations: 8% (28/336); Public Assistance 15% (329/2,185); Planning: 3% (14/454); Safety: 6% (5/83); Security: 8% (11/138)

MERS

36 Assigned

0 Unavailable

1 Deployed

35 Available

US&R

28 Assigned

2 Unavailable 2 Deployed

24 Available

FCO 2 Type I

49 Assigned 4 Unavailable 37 (25 FCOR) Deployed

8 Available

Joint Preliminary Damage Assessments

D 1	State /		IA Number		f Counties	O
Region	Location	Incident	PA	Requested	Complete	Start – End
	VT	Severe Storms and Flooding Jun 23	IA	0	0	N/A
1	l VI		PA	2	0	7/8 – TBD
V	V MN	Flooding Jun 16	IA	42	4 (+4)	7/9 – TBD
V			PA	0	0	N/A
	NE NE	Severe Storms May 20-Jun 3	IA	0	0	N/A
\ \/!!			PA	18	17 (+10)	6/24 - TBD
VII	VII KS	Severe Storms and Flooding May 18-19	IA	0	0	N/A
			PA	14 (+3)	7 (+7)	7/2 – TBD



Declaration Requests in Process – 10

State / Tribe / Territory - Incident Description	Туре	IA	PA	НМ	Requested
OH - Train Derailment	DR	Х	Х	Х	Jul 3, 2023
AK – Structure Fire (South Tongass)	DR		Х	Х	May 30
MI - Severe Storm and Tornadoes	DR	Χ		Х	Jun 6
PR – Severe Storms, Flooding, Landslides, and Mudslides	DR	Χ	Х	Х	Jun 7
Chickasaw Nation - Severe Storms	DR		Х	Х	Jun 11
MO – Severe Storms, Straight-line Winds, Tornadoes, and Flooding	DR	Χ	Х	Х	Jun 12
KY – Severe Storms, Straight-line Winds, Tornadoes, Landslides, and Mudslides	DR	Х	Х	Х	Jun 14
KS – Severe Storms, Straight-line Winds, Tornadoes, and Flooding	DR		Х	Х	Jun 24
IA - Severe Winter Storms and Snowstorms (Appeal)	DR		Х	Х	Jun 24
MT/*RBIR/**FBIC - Severe Winter Storm and Flooding	DR		Х	Х	Jun 28

^{*}Rocky Boy's Indian Reservation



^{**}Fort Belknap Indian Community

Declaration Amendments

Declaration	Number	Issued	Action
FEMA-4774-DR-KS	2	Jul 10	Appoints Andrew P. Meyer as FCO
FEMA-4797-DR-MN	1	Jul 10	Closes the incident period effective July 4, 2024
FEMA-4795-DR-NM	3	Jul 11	Adds 2 counties including the Mescalero Apache Tribe for permanent work [Categories C-G] (already designated for Individual Assistance and assistance for debris removal and emergency protective measures [Categories A and B]). Adds 2 counties for Individual Assistance and Public Assistance





Helping people before, during, and after disasters.



Scan to subscribe to this briefing.