FEMA National Watch Center

Daily Operations Briefing

Sunday, January 14, 2024 8:30 a.m. ET



National Current Ops / Monitoring

| New | Sign | ifica | nt Inc | cider | nts / | <u> </u> | ngoing Ops | 5 |
|-----|------|-------|--------|-------|-------|----------|------------|---|
| | | | _ | | • | | • | _ |

No significant incidents/operations

Hazard Monitoring

- Heavy Snow Central Great Basin to the Central Plains,
 Lower Mississippi Valley to the Tennessee Valley, and the
 Great Lakes to the Northeast
- Freezing Rain Southern Plains and Lower Mississippi Valley

Disaster Declaration Activity

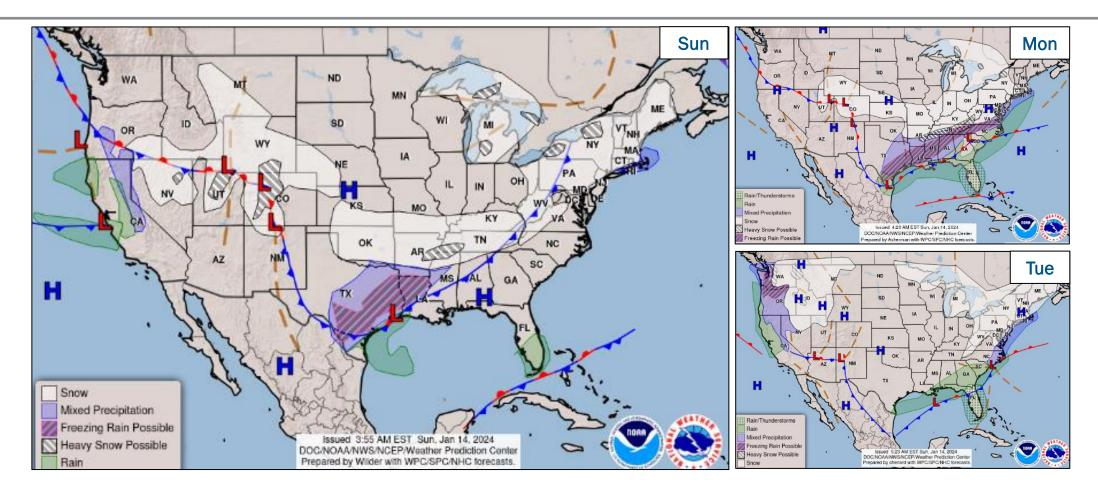
Approval: Emergency Declaration – CT

Event Monitoring

No significant events

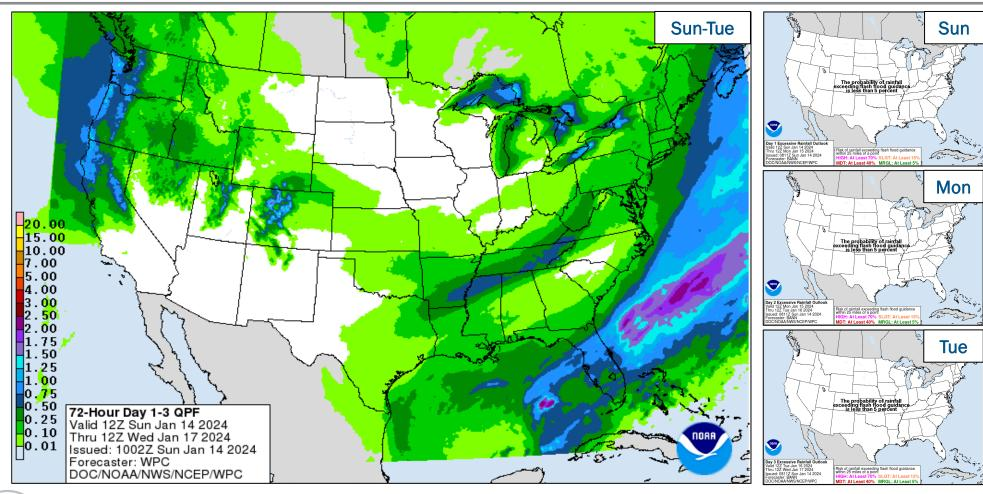


National Weather Forecast



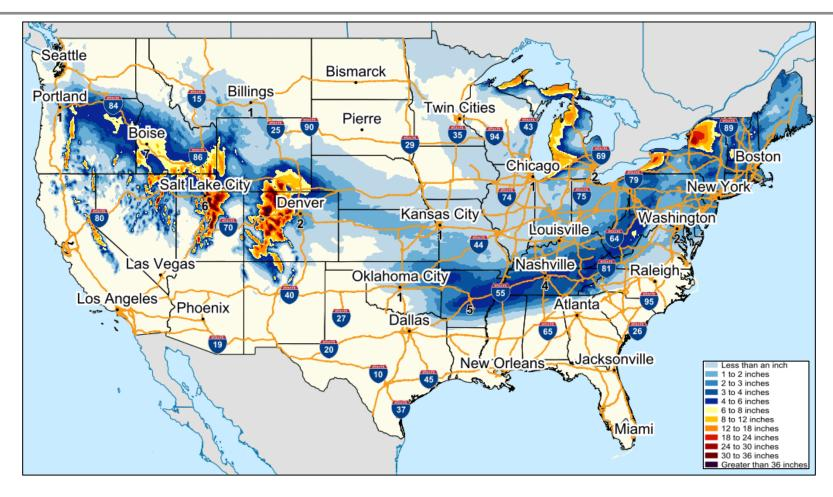


Precipitation & Excessive Rainfall





Snowfall Forecast



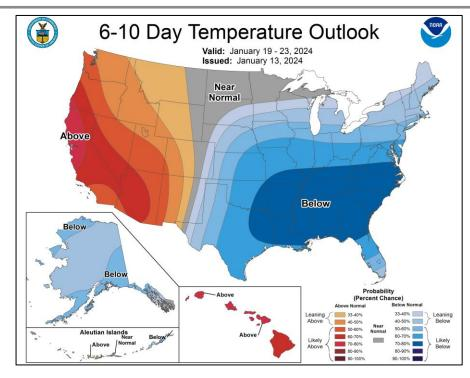


Ice Accumulation Forecast

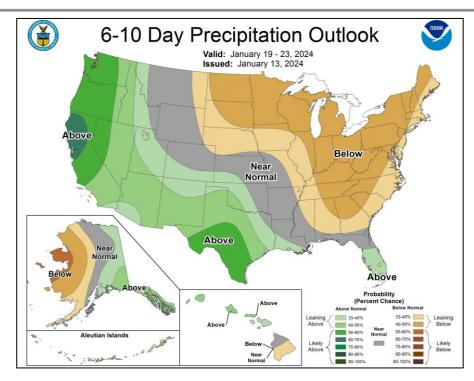




Long Range Outlooks – Jan 19-23



6-10 Day Temperature Probability



6-10 Day Precipitation Probability



FEMA Common Operating Picture

Offices

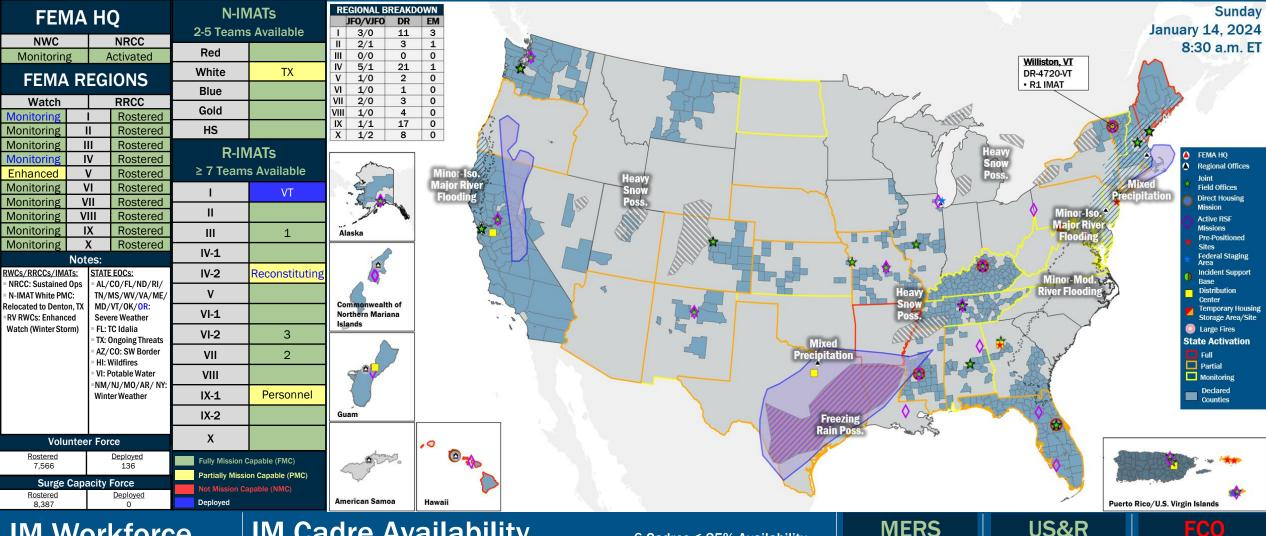
Field Offices

Disasters

Emergency Declarations

Direct Housing Missions

RSF-Supported **Disasters**



IM Workforce

13.680 Assigned 3,986 (-13) Unavailable 4,961 (-45) Deployed

35% (+1) /4,733 (+46) Available

IM Cadre Availability

6 Cadres ≤ 25% Availability

Environmental Planning and Historic Preservation: 22% (181/811); Field Leadership: 23% (34/146); Hazard Mitigation: 25% (307/1,217); Public Assistance: 18% (391/2,169); Planning: 19% (89/465); Safety: 21% (17/82)

36 Assigned

0 Unavailable 0 Deployed

36 Available

US&R

28 Assigned 1 Unavailable 0 Deployed

27 Available

5 Unavailable 35 (23 FCOR) Deployed

9 Available

49 Assigned

Joint Preliminary Damage Assessments

| Region | State / | la cido na | IA | Number o | f Counties | Chart Food |
|--------|--------------|---|----|-----------|------------|-------------|
| | Location | Incident | PA | Requested | Complete | Start – End |
| | NIII | Flooding Dec 17 and continuing | IA | 0 | 0 | N/A |
| | NH | | PA | 10 | 0 | 1/2 - TBD |
| I | ME | Flooding Dec 18-21 | IA | 0 | 0 | N/A** |
| | | | PA | 10 | 4 | 12/29 - TBD |
| | VT | Flooding Dec 17-19 | IA | 0 | 0 | N/A |
| | | | PA | 10 | 0 | 1/2 - TBD |
| IV | E | FL Severe Storms and Tornadoes Jan 8-12 | IA | 3 | 0 | 1/13 - TBD |
| | FL | | PA | 3 | 0 | 1/13 - TBD |
| Х | WCA* (AK) | , <u> </u> | IA | 1 | 0 | 1/17 - TBD |
| | | | PA | 1 | 0 | 1/17 - TBD |

^{*}Wrangell Cooperative Association, **Corrected Totals



Emergency Declaration Approval - Connecticut

Declaration: Emergency Declaration – FEMA-3604-EM-CT

Date Requested: Jan 12

Date Approved: Jan 13

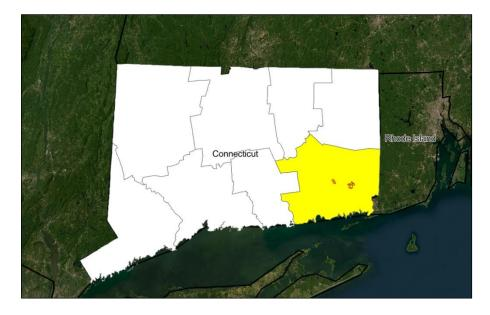
Incident: Severe Storms, Flooding, and a Potential Dam Breach

Incident Period: Jan 10 and continuing

Provides:

PA: 1 county, and the Mohegan Tribal Nation, and Mashantucket Pequot Tribal Nation

FCO: Robert V. Fogel



PA



Declaration Requests in Process - 9

| State / Tribe / Territory - Incident Description | Туре | IA | PA | НМ | Requested |
|---|------|----|----|----|-----------|
| OH - Train Derailment | DR | Χ | Х | Х | Jul 3 |
| Inupiat Community of the Arctic Slope (ICAS) - Severed Undersea Fiber Optic Line - APPEAL | EM | | Χ | | Aug 23 |
| WA - Wildfires | DR | Χ | Χ | Х | Oct 4 |
| MI – Severe Storms, Tornadoes, and Flooding | DR | Χ | Χ | Х | Oct 18 |
| KY – Severe Storms, Tornadoes, Straight-Line Winds, and Flooding – APPEAL | DR | Χ | | | Oct 23 |
| WV – Severe Storms, Flooding, Landslides, and Mudslides | DR | Χ | | Х | Oct 25 |
| NY – Severe Storm and Flooding | DR | | Χ | Х | Nov 29 |
| MA – Severe Storms and Flooding | DR | Χ | Χ | Х | Dec 11 |
| AK – Severe Storms, Flooding, and Landslides | DR | Х | Х | Х | Jan 8 |
| CT – Severe Storm, Flooding, and Dam Breach - Approved | EM | | X | | Jan 12 |





Helping people before, during, and after disasters.



Scan to subscribe to this briefing.