The Disaster Center is dedicated to the idea that disaster mitigation is cost effective and individuals pursuing their own interest are the greatest potential force for disaster reduction.

Please consider making a small donation to the Disaster Center



When disaster mitigation is cost effective, we are on the road to bringing disasters to an end.

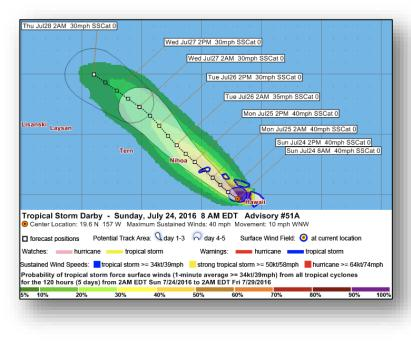


# **FEMA**

# Daily Operations Briefing Sunday, July 24, 2016 8:30 a.m. EDT

### Central Pacific – Tropical Storm Darby





#### Tropical Storm Darby: (Advisory #51 as of 5:00 a.m. EDT)

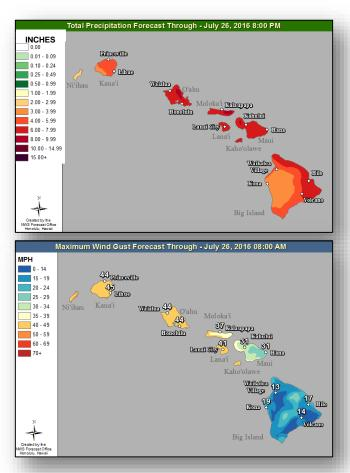
- Located 145 miles SSE of Honolulu, HI
- Moving WNW at 10 mph
- Maximum sustained winds 40 mph
- Slight weakening by Monday
- Tropical storm force winds extend 70 miles
- Tropical storm force winds expected or occurring over portions of the Big Island, Maui, Oahu, and Kauai
- Storm total rainfall amounts of 8-12 inches, with isolated maximum amounts of 15 inches possible; flash flooding and landslides possible
- Surf reaching 15-20 feet along windward facing shores of the Big Island and Maui county; 10-14 foot surf possible along east facing shores of the rest of the islands

#### Watches/Warnings

- Tropical Storm Warning in effect for all islands in Hawaii
- Flash Flood Watch for Oahu, Kahoolawe, Lanai, Maui, Molokai, and the Big Island
- High Surf Warning in effect for east facing shores of the Big Island and Maui

### Central Pacific – Tropical Storm Darby





#### Impacts:

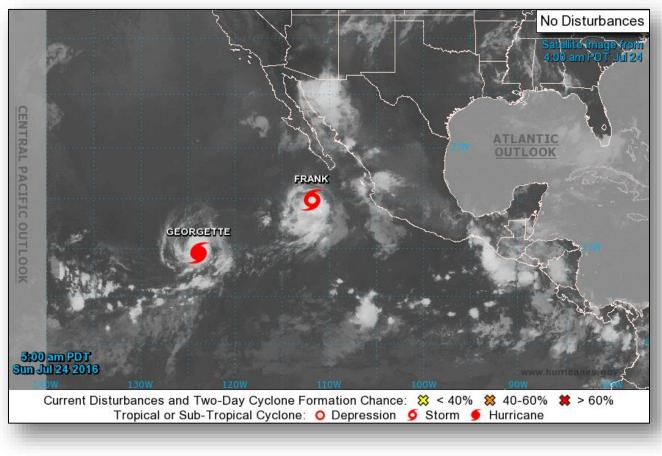
- No injuries/fatalities reported
- All ports closed for the Big Island, Oahu, and Maui county
- All other airports open
- Minor road blockages reported on the Big Island and Maui county
- One cell tower out of service on the Big Island
- Minimal power outages: 30 customers without power on the Big Island, down from peak of 3,400 (*Region 9 report as of 1:00 am EDT*)
- 22 shelters open with 162 occupants (ARC report as of 6:36 am EDT)

#### **State/Federal Response:**

- Governor declared State of Emergency
- HI EOC at Partial Activation
- HI National Guard activated for possible damage assessments
- Region IX IMAT and LNOs deployed to HI and Maui County EOCs
- Region IX RRCC not activated; RWC at Watch/Steady State
- No requests for FEMA assistance

#### Tropical Outlook - Eastern Pacific

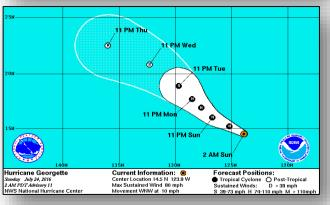




### Tropical Outlook – Eastern Pacific







#### Tropical Storm Frank: (Advisory #11 as of 5:00 a.m. EDT)

- Located 240 miles SSW of southern tip of Baja California Mexico
- Moving NW at 8 mph
- W or WNW track is expected for the next couple of days
- Maximum sustained winds 65 mph
- Weakening forecasted Monday
- Tropical storm force winds extend 90 miles

#### Hurricane Georgette: (Advisory #11 as of 5:00 a.m. EDT)

- Located 1,085 miles WSW of southern tip of Baja California Mexico
- Moving WNW at 10 mph
- Turn toward the NW motion with decrease in forward speed expected over the next 48 hours
- Maximum sustained winds 80 mph
- Additional strengthening possible during the next 12 to 24 hours
- Hurricane force winds extend 25 miles; tropical storm force winds extend 70 miles

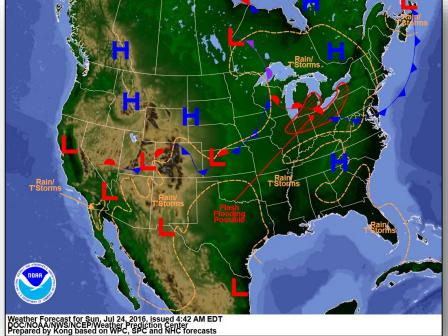
### Tropical Outlook - Atlantic

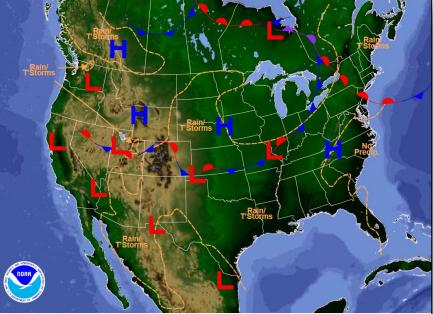




#### National Weather Forecast







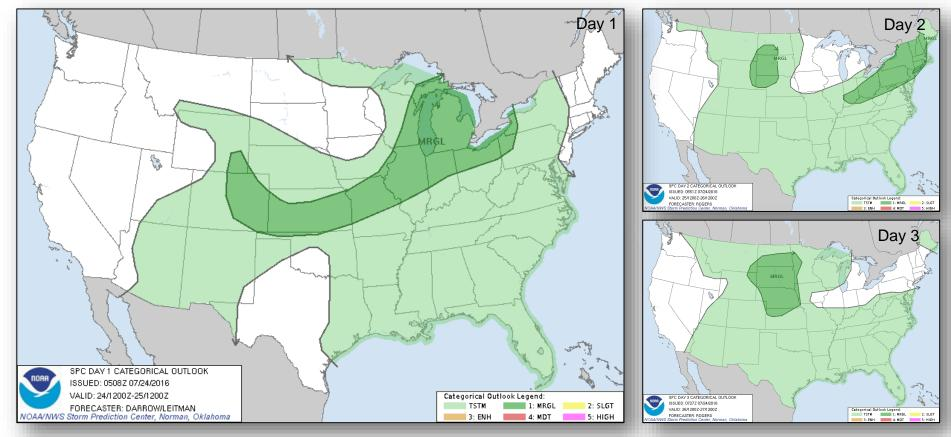
Weather Forecast for Mon. Jul 25, 2016, issued 4:51 AM EDT Sun, Jul 24, 2016 DOCINOAA/NWS/NCEPWeather Prediction Center Prepared by Kong based on WPC, SPC and Net Corecasts

Tomorrow

Today

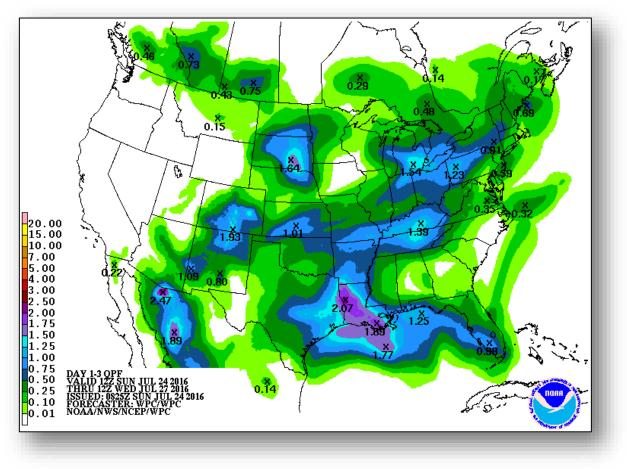
#### Severe Weather Outlook – Days 1-3

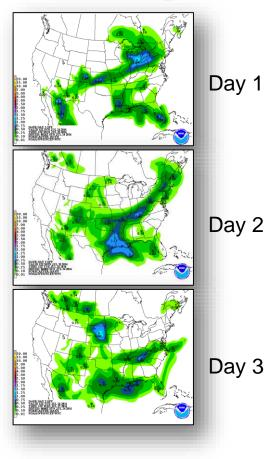




#### Precipitation Forecast – Days 1-3

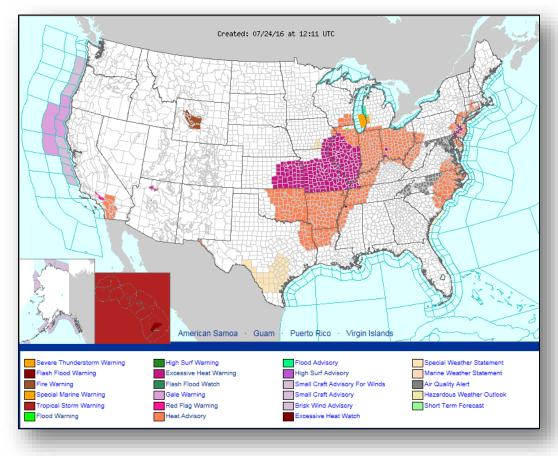






### Active Watches & Warnings





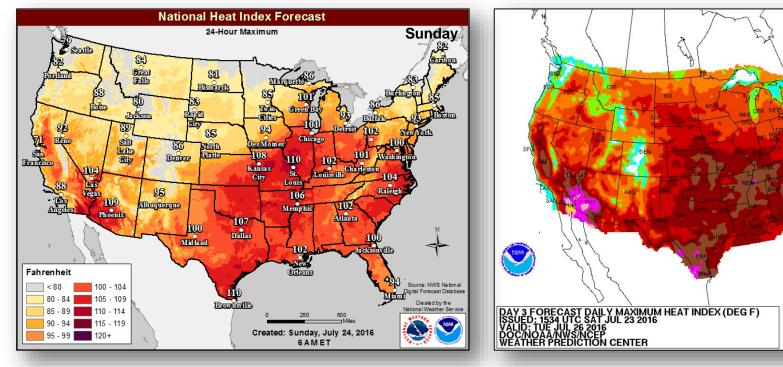
### Prolonged Heat Wave



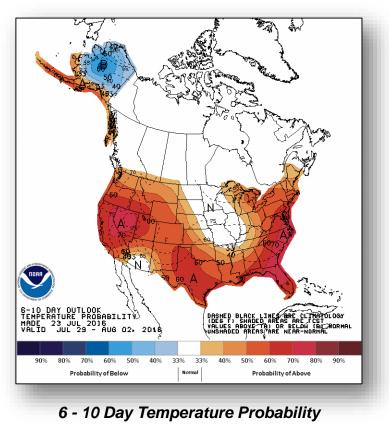
70 75 80 85 90 95 100 105

110 115

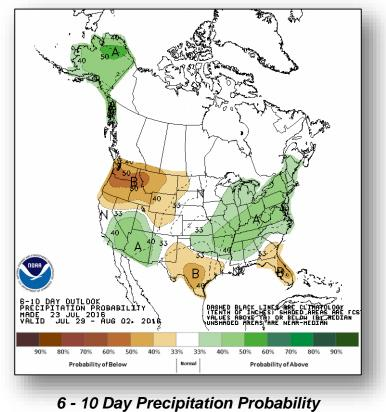
hotiesday



### 6 - 10 Day Outlooks



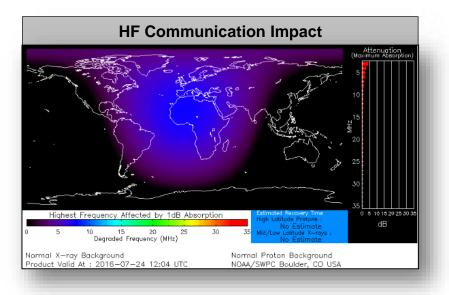





### Space Weather



	Past 24 Hours	Current	Next 24 Hours
Space Weather Activity	Minor	None	None
Geomagnetic Storms	None	None	None
Solar Radiation Storms	None	None	None
Radio Blackouts	R1	None	None





#### Sand Fire – California



Fire Name	Location	Acres burned	% Contained	Est. Full Containment	FMAG	Structures Lost / Threatened	Fatalities / Injuries
Sand	Los Angeles County, CA (5 miles north of Los Angeles)	20,000	10%	July 29	Approved July 23	1 / 1,200 homes	0/0

#### **Current Situation**

- Fire began on July 22 and has burned over 20k acres of Federal, State, County, and private land
- FMAG approved July 23
- Estimated population threatened: 45K
  - Communities threatened include Sylmar, Lancaster, Pacoima, Placerita, Sand Canyon, and Aqua Dulce
- Mandatory evacuations in effect for 1,500 people
- 2 shelters open with 5 occupants



### Joint Preliminary Damage Assessments



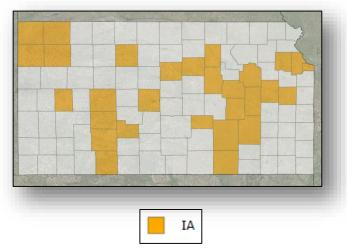
Region	State /	Event	IA/PA	Number of	Start – End		
Locati	Location			Requested	Complete		
V	WI	Severe Storms & Flooding July 11 -12, 2016	PA	8 counties 2 tribes	0 0	7/25 – TBD	

## Major Disaster Request – Kansas



#### <u>July 21, 2016</u>

- Request for Major Disaster Declaration for severe storms, tornadoes & flooding during the period of May 22-31, 2016
- Requesting:
  - Public Assistance for 29 counties
  - Hazard Mitigation statewide



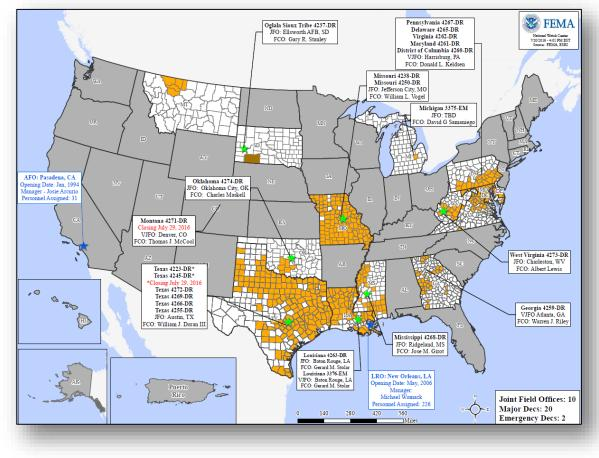
#### Disaster Requests & Declarations



Declaration Requests in Process		Requests APPROVED (since last report)	Requests DENIED (since last report)
2	Date Requested	0	1
CA – DR Fire	July 15, 2016		Denied July 22, 2016
MT – DR Tornado	July 20, 2016		
KS – DR Severe Storms, Tornadoes, and Flooding	July 22, 2016		

### Open Field Offices as of July 24, 2016





#### FEMA Readiness - Deployable Teams & Assets



Deployable Teams & Assets											
Resource	Status	Total	FMC Available				Partially Available	Not Available	Detailed, Deployed, Activated	Comments	Rating Criterion
FCO		37	11	30%	0	2	24		OFDC Readiness: FCO Green Yellow Red Type 1 3+ 2 1		
FDRC		9	2	22%	0	1	6		Type 2     4+     3     2       Type 3     4     3     2       FDRC     3     2     1		
US&R		28	26	93%	1	0	1	NJ TF-1 Partially Mission Capable PA TF-1 Red NMC for Federal Service (tasked locally for Democratic National Convention operations through July 29)	Green = Available/FMC     Yellow = Available/PMC     Red = Out-of-Service     Blue = Assigned/Deployed		
National IMAT		3	3	100%	0	0	0	West: Primary (On Call)	Green: 3 available     Yellow: 1-2 available     Red: 0 avail (Individual N-IMAT red if 50% of     Section Chiefs and/or Team Leader is     unavailable for deployment.)		
Regional IMAT		13	7	54%	0	0	6	Region II: Returned from MD Region V: Returned from OH <u>Deployed:</u> Region I: WV (4273-WV) Region III: WV (4273-WV) Region IV: Team 1 to WV (4273-WV) Region VI: Team 1 to TX (4266-TX) Region VII: TX (4272-TX) Region IX: Team 2 to HI (TS Darby)	<ul> <li>Green: &gt;6 teams available</li> <li>Yellow: 4 - 6 teams available</li> <li>Red: &lt; 4 teams available</li> <li><i>R-IMAT also red if TL Ops/Log Chief is unavailable &amp; has no qualified replacement</i></li> </ul>		
MERS Teams		18	14	78%	0	0	4	Deployed: Denton: 2 teams to TX (4272-TX) Denver: 1 team to OH (RNC 2016 through 7/25) Maynard: 1 team to WV (WV-4273)	• Green = >66% available • Yellow = 33% to 66% available • Red = <33% available		

#### FEMA Readiness - National & Regional Teams



	National/Regional Teams												
Resource	Status	Total	FMC Available						Partially Available	Not Available	Status	Comments	Rating Criterion
NWC		5	5	100%	0	0	Watch / Steady State						
NRCC		2	2	100%	0	0	Not Activated						
HLT		1	1	100%	0	0	Activated		• Green = FMC • Yellow = PMC				
DEST							Not Activated		• Red = NMC				
RRCCs		10	10	100%	0	0	Not Activated						
RWCs/MOCs		10	10	100%	0	0	Not Activated						



FEMA's mission is to support our citizens and first responders to ensure that as a nation we work together to build, sustain, and improve our capability to prepare for, protect against, respond to, recover from, and mitigate all hazards.