The Disaster Center is dedicated to the idea that disaster mitigation is cost effective and individuals pursuing their own interest are the greatest potential force for disaster reduction.

Please consider making a small donation to the Disaster Center



When disaster mitigation is cost effective, we are on the road to bringing disasters to an end.



FEMA Daily Operations Briefing Monday, October 28, 2019 8:30 a.m. EDT

National Current Operations & Monitoring



Significant Incidents or Threats:

- Kincade Fire, CA
- Extreme and critical fire weather CA
- Red Flag Warnings CA
- High Wind Warnings southern CA

Tropical Activity:

- Atlantic: Disturbance 1: Low (20%); Tropical Storm Pablo
- Eastern Pacific: No new tropical cyclones expected during the next five days
- Central Pacific: No new tropical cyclones expected during the next five days
- Western Pacific: No activity affecting U.S. interests

Declaration Activity: None

Kincade Fire – CA

Situation:

Kincade Fire is currently threatening several towns in Sonoma County. Critical fire weather conditions and Red Flag Warnings are in effect.

Lifeline Impacts: (Region IX SLB and Incident Report) Safetv and Securitv

- Mandatory evacuations in effect for 185,980 people
- 3 tribes evacuated (Dry Creek Rancheria, Cloverdale Rancheria of Pomo Indians of California, Lytton Rancheria of California)

Food, Water, Shelter

• 14 shelters open with 3,211 occupants

Health & Medical

• 3 hospitals, 2 nursing homes, and 1 dialysis center evacuated

Energy (Power & Fuel)

- 1 million customers without power due to a combination of fire and Public Safety Power Shutoff
- Geyserville Geothermal Power Plant threatened with some damage *Communications*
- Vulnerability assessments ongoing

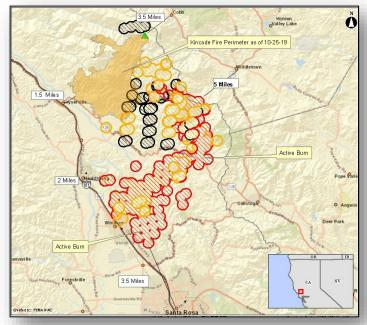
Transportation

Major road closures (portions of Highway 101 and SR 128)

State/Local Response:

- CA EOC at Full Activation
- Governor declared a statewide emergency
- National Guard has been activated





FEMA/Federal Response:

- FMAG FEMA-5295-FM-CA approved October 24
- Region IX RWC at Steady State, continues to monitor
- Region IX IMAT- 1, select ESFs, and 2 LNOs deployed to CA EOC
- ISB/SMT and MERS deployed to CA
- NWC at Steady State, continues to monitor

Wildfire Summary

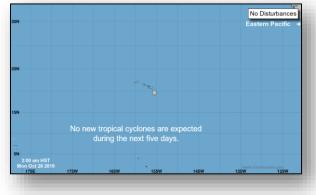


Fire Name	FMAG #	Acres Burned	Percent Contained	Evacuations	Structu	Fatalities /		
(County, ST)					Threatened	Damaged	Destroyed	Injuries
Kincade (Sonoma, CA)	FEMA-5295- FM-CA	54,298 (+28,343)	5% (-6)	M: 185,980 (+95,980) V: 0	H*: 70,575 (+52,275)	H: 11 (+3)	H: 39 (+8)	F: 0
					O: 9,100 (+3,900)	O: 6	O: 55 (+9)	I: 0

*Homes includes single residences, multiple residences (apartments, condos, townhomes) and mixed commercial/residential properties

Tropical Outlook – Five Day

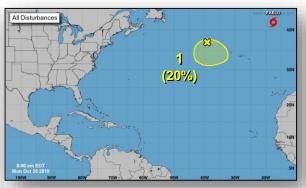




Central Pacific



Eastern Pacific



Atlantic

Disturbance 1 (As of 8:00 a.m. EDT)

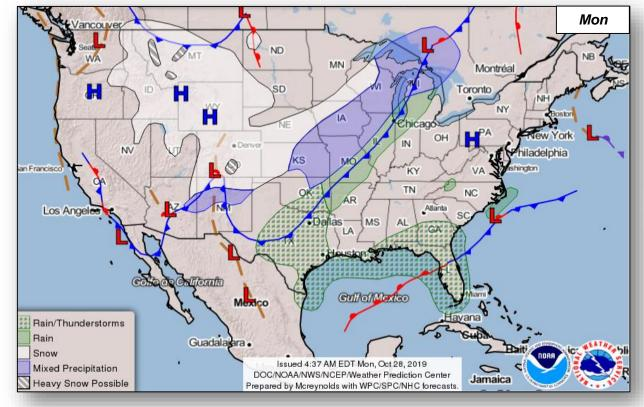
- Several hundred miles WNW of the Azores
- Formation chance through 48 hours: Low (10%)
- Formation chance through 5 days: Low (20%)

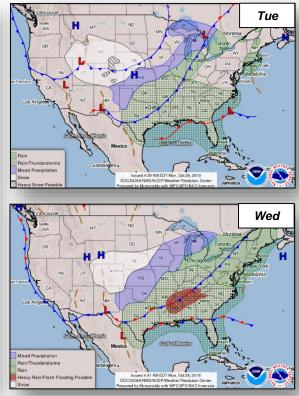
Tropical Storm Pablo (Advisory #11 as of 5:00 a.m. EDT)

- 725 miles NE of Lajes Air Base in the Azores
- Moving N at 5 mph
- Maximum sustained winds 50 mph
- Tropical storm force winds extend 45 miles
- Expected to become post-tropical later this morning and dissipate on Tuesday

National Weather Forecast

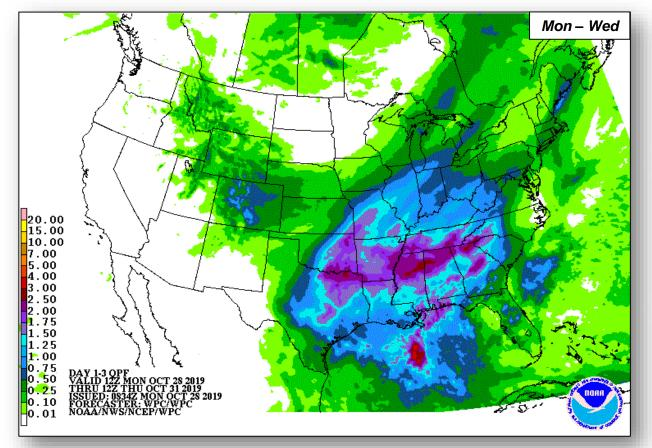


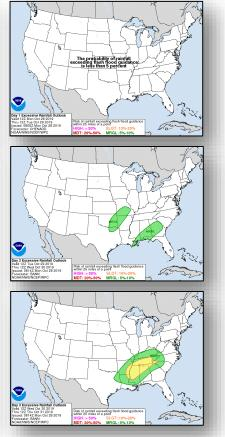




Precipitation & Excessive Rainfall







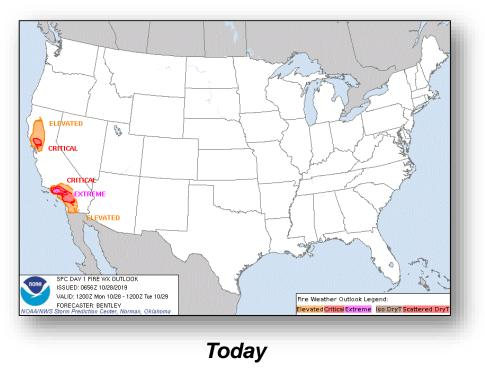
Mon

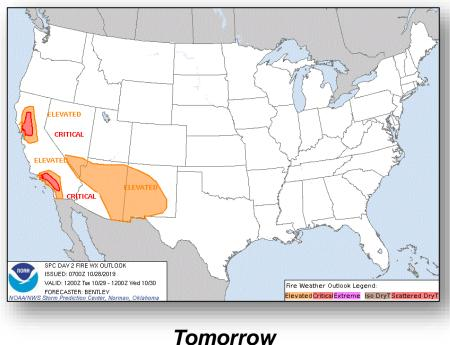
Tue

Wed

Fire Weather Outlook

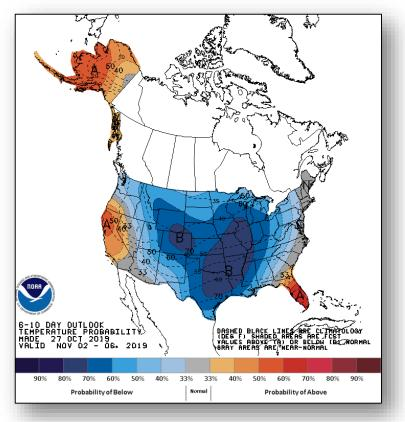




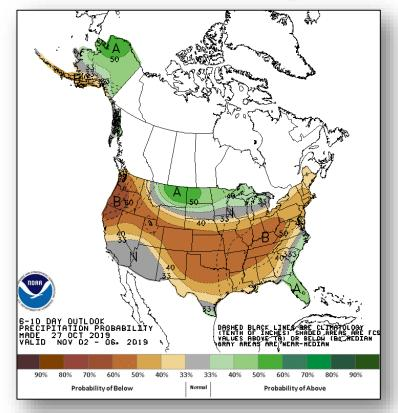


Long Range Outlooks – Nov 2-6





6-10 Day Temperature Probability

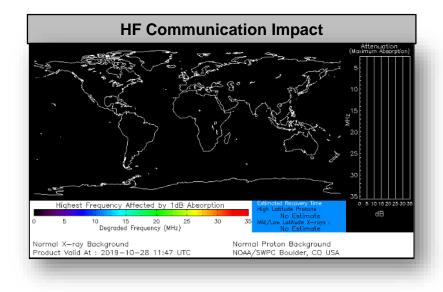



6-10 Day Precipitation Probability

Space Weather



	Space Weather Activity	Geomagnetic Storms	Solar Radiation	Radio Blackouts		
Past 24 Hours	None	None	None	None		
Next 24 Hours	None	None	None	None		
For further information on NOAA Space Weather Scales refer to: <u>http://www.swpc.noaa.gov/noaa-scales-explanation</u>						





Joint Preliminary Damage Assessments



Region	State / Location	Event	IA/PA	Number of	Start – End	
		Event	IA/PA	Requested	Completed	Start – End
VI	τv	Severe Weather and Tornadoes October 21, 2019	IA	0	0	N/A
			PA	2	0	10/25 - TBD

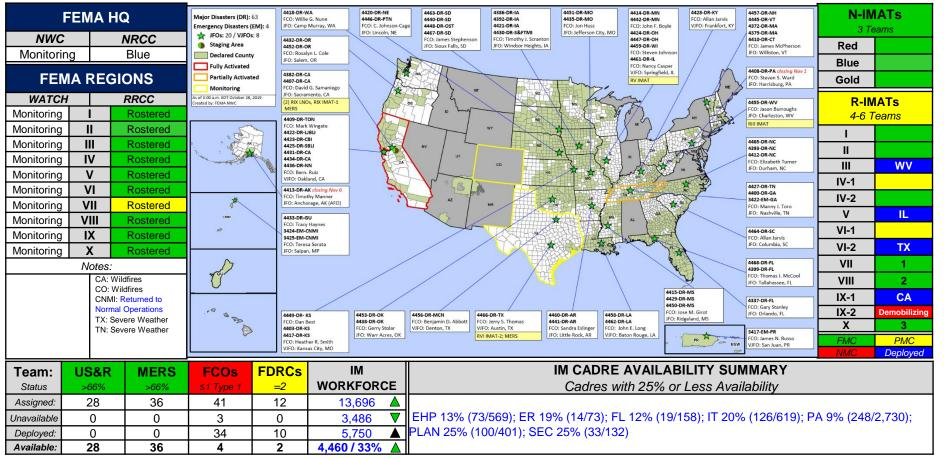
Declaration Requests in Process – 1



State / Tribe / Territory – Incident Description	Туре	IA	ΡΑ	НМ	Requested
NE - Severe Storms, Straight-line Winds, Tornadoes, and Flooding	DR	Х	Х	Х	Oct 24

FEMA Common Operating Picture







FEMA's mission is helping people before, during, and after disasters.

Click here to subscribe to this briefing.